

# ART DECO INVENTORY

INFORMATION & PHOTOGRAPHS



# **ART DECO INVENTORY**

# CONTENTS

#### PAGE

i	Notes
ii - v	Maps of Napier
vi - x	Numerical List of Buildings
xi - xv	Alphabetical List of Buildings

# **PUBLICATION DETAILS**

First edition published 1991 Compiled by Amanda Bilman and Tom Gill for the ART DECO TRUST in association with the NAPIER CITY COUNCIL

> Revised 1995 & 1997 by Kirsten Ratcliffe (Napier City Council)

Second Edition published 2004 Compiled by Napier City Council with the assistance of The Art Deco Trust



# NOTES

Name of Building	This is either the current name on the building's facade, the name of its current owner or the name of the original owner
Architect:	The Architect responsible for the post-quake appearance of the building, unless specified otherwise
Builder:	The Builder responsible for the post-quake appearance of the building, unless specified otherwise
Cost:	Generally the contract price taken for the building permit application
Historic Places Trust Classification:	The classification assigned to the building under the Historic Places Act 1993 The categories are:
	<b>Category 1:</b> Places of outstanding historical, special or cultural heritage, significance or value
	<b>Category 2:</b> Places of historical or cultural heritage, significance or value

Plans in existence: All building 'X' files are held at Napier City Council offices. The Natusch Partnership and Dead Storage D/S files are held at Judd Fenwick Team Architecture Ltd, 1 Craven Street, (please note that there is a search and copy charge to view these plans). The Louis Hay Dead Storage files are held at the Hawkes Bay Museum.

In addition to the photograph references given in this inventory, there are many photos held by the Art Deco Trust, The Alexander Turnbull Library (Wellington) and the Berry Library (Hawkes Bay Museum).

The Berry Library collection includes colour transparencies taken in 1982 by the late James White.

#### THE PARAMETERS OF THE ART DECO INVENTORY

The term 'Art Deco' is used in Napier, and in this Inventory, to describe the era in which Napier's pre and post-earthquake buildings were designed and erected. Not all of the buildings in this period were in the Art Deco style, which didn't appear in New Zealand until the mid 1920s and in Napier until 1930. A description of the architectural styles seen in Napier, extracted from the book "The Art Deco City" (pub. Art Deco Trust 1998) is included below.

The period covered by the Art Deco Inventory is from 1920 until 1940. The buildings of the 1920s were the result of an period of intense building activity in Napier, which was part of a world-wide phenomenon, and all survived the 1931 earthquake.

#### **NAPIER'S ARCHITECTURAL STYLES**

#### ART DECO

The term Art Deco, coined in the 1960s, is today used to describe the many variations of the style which began to evolve around 1905 but became widely known only after the *1925 Exposition des Arts Decoratifs et Industriels* in Paris. Encompassing the progression of the style from its early Classical influence, evident at the Exposition, through its zigzag, Egyptian influenced stage in the late twenties, into the streamline moderne that held sway in the thirties, the term sometimes stirs purists to argue in favour of replacing it with the name Art Moderne. But it now has world-wide currency and any attempt to change it seems doomed to fail.

Broadly speaking, the style expresses the confident, brash and sometimes vulgar spirit of its age, when the excitement of speed and burgeoning technology, the social freedom of 'the new woman', the relaxation of old standards promoted in particular by the movies, democratisation and personal freedom set the modern age well and truly on its path through the 20<sup>th</sup> century.

#### STRIPPED CLASSICAL

During the inter-war period, and particularly in the 1920s, classicism as promoted by the *École des Beaux Arts* in Paris maintained its popularity but in a stripped down version which suited the move away from Edwardian bombast. Classical details were reduced in number and became more bland, and deep set classical facades with a row of columns beneath a pediment were replaced by engaged columns or shallow pilasters. In Napier, a comparison between the Public Trust Building of 1922, the State Insurance of 1932 and the T&G Building of 1936 shows the progression from deep to low relief ornament and less of it.

Stripped Classical may also incorporate indigenous, modern or even Art Deco ornament, to a point where it might be termed by some to be an Art Deco building. The ASB Bank and the former Government Building in Napier are examples of this.

#### THE INTERNATIONAL STYLE

At the Bauhaus Design School, founded in Germany in 1919, the philosophy of "the building as a machine" was adopted and stark structures of steel, glass and white concrete began to come off the drawing boards. By 1930, the style was making an impact in Britain and Europe, and from the mid-thirties in the United States, where some of the Bauhaus leaders took up residence after the Nazis closed the school. Bauhaus designers considered that ornamentation was not only unnecessary, but inherently bad. Form should follow function and an object designed to do its job well must automatically be beautiful. The name "International Style" was given because the style was used world-wide without consideration of local techniques, materials, climate or culture.

The earliest examples of this style seen in Napier are the former AA Building in Herschell Street, the 1954 wing of the Hawke's Bay Museum on the corner of Herschell and Browning Streets, and the former Nurses' Home, corner of Spencer Road and Napier Terrace on Hospital Hill. All of these were designed by Lawrence Williams.

#### SPANISH MISSION

Originating in the south-west states of North America, the Spanish Mission style was popular in new world countries, especially those with climates similar to California. It arrived in New Zealand in 1913 when the Auckland Grammar School was completed, and in Hawke's Bay with Iona College in 1914 and the Hastings Municipal Theatre in 1915, though the former may perhaps be considered more Italian in flavour than Spanish.

By the 1920s, Spanish Mission had become extremely popular in Southern California, partly because it was promoted by cement manufacturers as suiting earthquake-proof reinforced concrete construction, and partly because it was becoming identified as the style used in the homes of movie stars. The style is characterised by smooth cream walls, which echo the lime-washed plaster mud brick walls of the early Spanish Mission stations, tiled parapets to protect the walls from erosion by rain, small square or larger round-arched windows, balconies, and the usual elements of Spanish ornament – inlaid tiles, wrought iron, and baroque decoration.

In 1931, before Napier's reconstruction commenced, suggestions were made that the 'Spanish style', as used in Santa Barbara following its earthquake of 1926, would be suitable for Napier and would bring a harmony of style to the city. The idea did not take root, but to most people, the buildings which we now describe as Art Deco were rather Spanish in style, and were often described as such, or as 'Free Spanish style' in newspaper accounts.

#### THE CHICAGO SCHOOL AND THE PRAIRIE STYLE

The classification of buildings in the Chicago School and the Prairie style often overlaps, since features of the first, which is most associated with Louis Sullivan's work in the 1880s and 1890s, were often seen in early examples of the second. In Napier, courtesy of Louis Hay, the Chicago School can be seen at its best in Rothmans Building, which uses Sullivan's favourite wide, round 'arch in a cube' form. The old AMP Building has Sullivanesque Art Nouveau ornament combined with the smaller round arches which are typical of early Frank Lloyd Wright buildings, designed soon after he left Sullivan's office where he worked and studied.

Wright's Prairie houses are echoed in the Community Centre in Clive Square and in the restaurant at the north end of the Marine Parade which was built in 1916 as a soldiers' club (Former Soldiers' Club). On many of Hay's non-residential buildings, the projecting flat roofs or the horizontal ledges give protection to the deep-set windows, the geometric decoration, and the raised bands giving paneled effects to the rough-cast stucco walls are all typical of the Prairie style, which although usually associated with Wright, was practiced by a number of mid-western architects early in the 20<sup>th</sup> century.

Robert McGregor Executive Director ART DECO TRUST

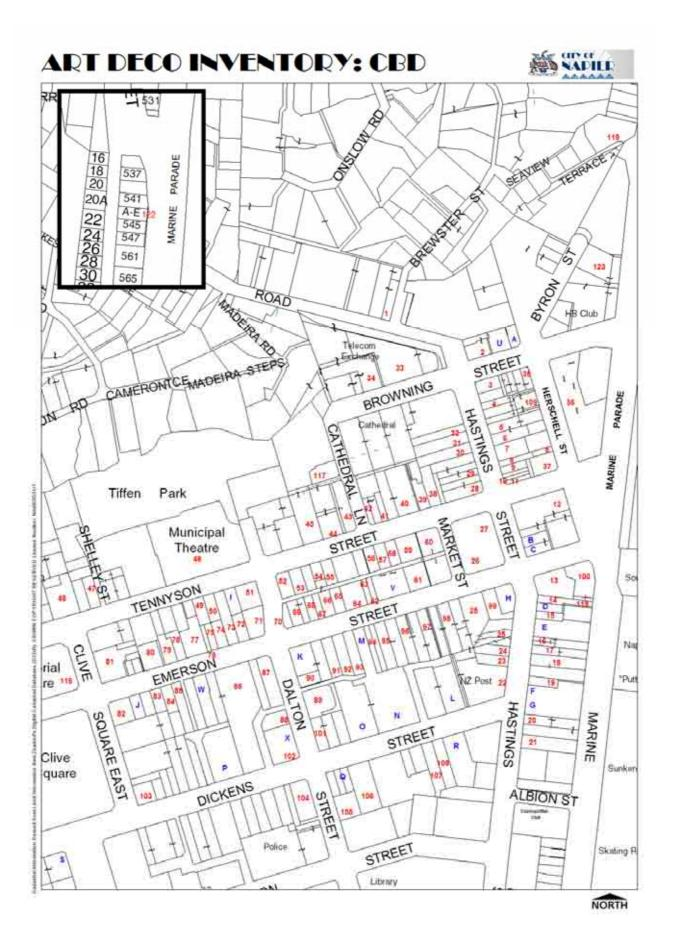


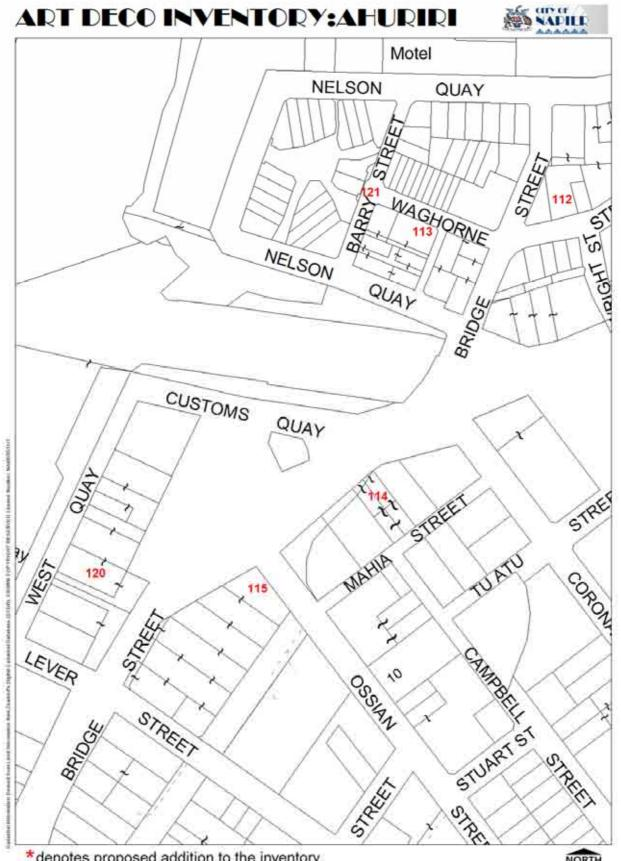
**ART DECO INVENTORY:** 

CBD

AHURIRI

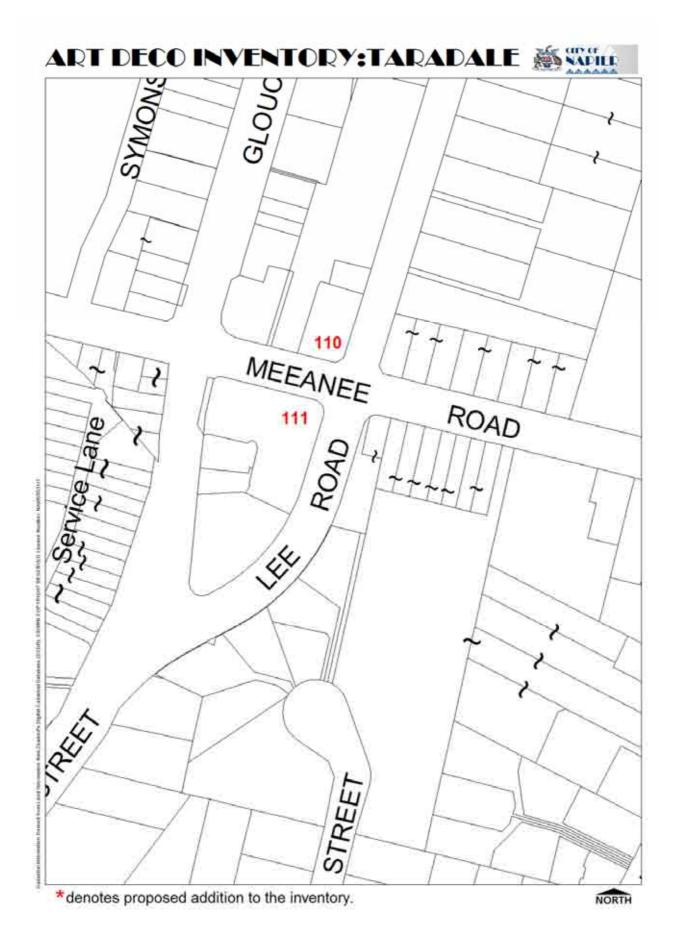
TARADALE





\*denotes proposed addition to the inventory.







#### Page No.

1	Empire Hotel (Former)	1
2	AMP Building	4
3	Taylors Dry Cleaners	7
4	Abbott's Building	9
5	Former McKenzie's Building	11
6	Parker's Chambers	13
7	Crombie Lockwood Building	16
8	Thorp's & Hay Buildings	18
9	Cox's Building	22
10	Holland's	24
11	Former Robert Holt Building	26
12	Masonic Hotel	28
13	ASB Bank	31
14	Mutual Chambers	34
15	McClurg's	36
16	Jessica's (Former Bestalls Building)	38
17	Haynes	40
18	Plaza Theatre (Former)	42
19	Callinicos Building	45
20	Paxie's Building	47
21	Former Northe's Building	49
22	Post Office	51
23	Hyde's Building	53
24	Bennett's	55
25	Farmers (Former Blythe's Building)	57
26	Criterion Hotel	60
27	Market Reserve Building	64
28	Bryant's Building	67
29	Ritchie's	69
30	Harston's	71
31	Ringland's	74
32	Barry Bros. Building	76
33	Former Ministry of Works	78

34	Telephone Exchange	81
35	County Hotel	83
36	HB Museum	86
37	New Zealand Insurance	89
38	Former McGlashan's Building	91
39	Former Macky, Logan & Caldwall	93
40	Daily Telegraph Building	95
41	Munster Chambers	98
42	Sainsbury Logan & Williams	100
43	Ross & Glendinning Building	102
44	Scinde Building	105
45	Former Murray Roberts Building	107
46	Municipal Theatre	109
47	Former Fire Chief's House	112
48	Deco Centre	114
49	Canning & Loudoun	117
50	Former Fenwick Flats	119
51	Public Trust Office	121
52	Hildebrandt's Building	123
		100
53	Former HB Building & Investment Society Building	125
53 54	Former HB Building & Investment Society Building Former McCulloch Butler & Spence Building	
		127
54	Former McCulloch Butler & Spence Building	127 129
54 55 56	Former McCulloch Butler & Spence Building Halsbury Chambers	127 129 131
54 55 56	Former McCulloch Butler & Spence Building Halsbury Chambers Devon House	127 129 131 133
54 55 56 57 58	Former McCulloch Butler & Spence Building Halsbury Chambers Devon House Tennyson Chambers	127 129 131 133 135
54 55 56 57 58 59	Former McCulloch Butler & Spence Building Halsbury Chambers Devon House Tennyson Chambers Gladstone Chambers	127 129 131 133 135 137
54 55 56 57 58 59 60	Former McCulloch Butler & Spence Building Halsbury Chambers Devon House Tennyson Chambers Gladstone Chambers Kaiapoi Building	127 129 131 133 135 137 139
54 55 56 57 58 59 60 61	Former McCulloch Butler & Spence Building	127 129 131 133 135 137 139 141
54 55 56 57 58 59 60 61 62	Former McCulloch Butler & Spence Building	127 129 131 133 135 137 139 141 143
54 55 56 57 58 60 61 62 63	Former McCulloch Butler & Spence Building Halsbury Chambers Devon House Tennyson Chambers Gladstone Chambers Kaiapoi Building Bowman's Building HB Chambers Olympic Properties (1936)	127 129 131 133 135 137 139 141 143 145
54 55 57 58 60 61 62 63 64	Former McCulloch Butler & Spence Building Halsbury Chambers Devon House Tennyson Chambers Gladstone Chambers Kaiapoi Building Bowman's Building HB Chambers Olympic Properties (1936)	127 129 131 133 135 137 139 141 143 145 147
<ol> <li>54</li> <li>55</li> <li>56</li> <li>57</li> <li>58</li> <li>59</li> <li>60</li> <li>61</li> <li>62</li> <li>63</li> <li>64</li> <li>65</li> </ol>	Former McCulloch Butler & Spence Building Halsbury Chambers Devon House Tennyson Chambers Gladstone Chambers Kaiapoi Building Bowman's Building HB Chambers Olympic Properties (1936) Olympic Properties (1949) Smith & Chambers Building.	127 129 131 133 135 137 139 141 143 145 147 149
<ol> <li>54</li> <li>55</li> <li>56</li> <li>57</li> <li>58</li> <li>59</li> <li>60</li> <li>61</li> <li>62</li> <li>63</li> <li>64</li> <li>65</li> <li>66</li> </ol>	Former McCulloch Butler & Spence Building	127 129 131 133 135 137 139 141 143 145 147 149 151
<ol> <li>54</li> <li>55</li> <li>56</li> <li>57</li> <li>58</li> <li>59</li> <li>60</li> <li>61</li> <li>62</li> <li>63</li> <li>64</li> <li>65</li> <li>66</li> <li>67</li> </ol>	Former McCulloch Butler & Spence Building	127 129 131 133 135 137 139 141 143 145 147 149 151 153
<ol> <li>54</li> <li>55</li> <li>56</li> <li>57</li> <li>58</li> <li>59</li> <li>60</li> <li>61</li> <li>62</li> <li>63</li> <li>64</li> <li>65</li> <li>66</li> <li>67</li> <li>68</li> </ol>	Former McCulloch Butler & Spence Building	127 129 131 133 135 137 139 141 143 145 147 149 151 153 155
<ul> <li>54</li> <li>55</li> <li>56</li> <li>57</li> <li>58</li> <li>59</li> <li>60</li> <li>61</li> <li>62</li> <li>63</li> <li>64</li> <li>65</li> <li>66</li> <li>67</li> <li>68</li> <li>69</li> </ul>	Former McCulloch Butler & Spence Building	127 129 131 133 135 137 139 141 143 145 147 149 151 153 155 157
<ul> <li>54</li> <li>55</li> <li>56</li> <li>57</li> <li>58</li> <li>59</li> <li>60</li> <li>61</li> <li>62</li> <li>63</li> <li>64</li> <li>65</li> <li>66</li> <li>67</li> <li>68</li> <li>69</li> </ul>	Former McCulloch Butler & Spence Building	127 129 131 133 135 137 139 141 143 145 147 149 151 153 155 157 159

73	CE Rogers	166
74	Fenwick Building	168
75	King Building	170
76	Singer Building	172
77	Colenso House	174
78	Hope Building	176
79	Northe & Sons	178
80	Former Stevens Building	180
81	Provincial Hotel	182
82	Concord House	185
83	Methodist Trustees Building	187
84	Boylands	189
85	Loo Kee & Co	191
86	Mid-City Plaza	193
87	Former Hotel Central	197
88	CB Hansen Building	201
89	Masson House	203
90	CD Cox	205
91	Welsford's	207
92	Lockyer's	209
93	Rice's Building	211
94	Former Triggs & Morgan Building	213
95	Hurst's Building	215
96	Clausens Building	217
97	Emerson Building	220
98	McGruers	222
99	Hannahs	224
100	)T & G Building	226
101	I Dalgety's Building	229
102	2 HB Farmers Garage	231
103	3 Waterworths	233
104	Former State Theatre	235
105	5 Chisholm Building	237
106	Gaiety Theatre	239
107	7 Eames Building	241
108	3 Golden Crown	243
109	Automobile Association Building (Former)	244
	) Taradale Town Hall	
111	I Taradale Hotel (McDonalds)	248

112	Crown Hotel	250
113	Union Hotel	252
114	Richardson's Building	254
115	National Tobacco Co. Building	256
116	Community Centre (Former Women's Rest)	260
117	Cathedral Lane Academy	262
118	Former Hector McGregor's Building	264
119	Former Soldiers' Club	266
120	NZ Shipping Co Building Ltd	268
121	Ellison & Duncan Facade	270
122	Ranui Flats	272
123	Napier Club	274



А	South British Insurance	. 277
В	Norwich Union Insurance	. 279
С	National Bank	. 281
D	Commercial Bank of Australia	. 283
Е	Henry Williams	. 284
F	Napier Gas Company	. 286
G	Smith Building	. 288
Н	ANZ	. 289
I	Canning Loudon & Derry	. 291
J	UFS Dispensary	. 292
Κ	E & D Building	. 294
L	Peach's Garage	. 296
Μ	Simmonds Building	. 297
Ν	Anderson & Hansen Motors	. 298
0	Stewart Greer Motors	. 300
Ρ	HB Electric Power Board	. 301
Q	Ozone Building	. 303
R	Sargood Son & Ewen	. 304
S	Thackeray House	. 305
Т	Gospel Hall	. 307
U	Williams & Kettle Building	. 308
V	Mayfair Theatre	. 310
W	Cosmopolitan Club	. 311
Х	Dalton Chambers	. 312



# ART DECO INVENTORY ALPHABETICAL LIST

Abbott's Building	9
AMP Building	4
ASB Bank	31
Automobile Association Building (Former)	244
Barry Bros. Building	76
Bennett's	55
Bowman's Building	139
Boylands	189
Briasco's Building	157
Bryant's Building	67
Burtons Building	164
Callinicos Building	45
Canning & Loudoun	117
Cathedral Lane Academy	262
CB Hansen Building	201
CD Cox	205
CE Rogers	166
Chisholm Building	237
Clausens Building	217
Colenso House	174
Community Centre (Former Women's Rest)	260
Concord House	185
County Hotel	83
Cox's Building	22
Criterion Hotel	60
Crombie Lockwood Building	16
Crown Hotel	250
Daily Telegraph Building	95
Dalgety's Building	229
Deco Centre	114
Devon House	131
Eames Building	241

Ellison & Duncan Facade	
Emerson Building	
Empire Hotel (Former)	1
Farmers (Former Blythe's Building)	57
Fenwick Building	
Former Fenwick Flats	
Former Fire Chief's House	112
Former HB Building & Investment Society Building	
Former Hector McGregor's Building	
Former Hotel Central	
Former Macky, Logan & Caldwall	93
Former McCulloch Butler & Spence Building	
Former McGlashan's Building	91
Former McKenzie's Building	11
Former Ministry of Works	
Former Murray Roberts Building	
Former Northe's Building	
Former Robert Holt Building	
Former Soldiers' Club	
Former State Theatre	
Former Stevens Building	
Former Triggs & Morgan Building	
Gaiety Theatre	
Gallate's	
Gladstone Chambers	
Golden Crown	
Halsbury Chambers	
Hannahs	
Harston's	71
Haynes	
HB Chambers	
HB Farmers Garage	
HB Museum	
Hildebrandt's Building	
Holland's	24
Hope Building	
Hurst's Building	215
Hyde's Building	53
Jessica's (Former Bestalls Building)	

JS Golding	149
Kaiapoi Building	137
Kidsons Building	159
King Building	170
Lockyer's	
Loo Kee & Co	
Market Reserve Building	64
Masonic Hotel	
Masson House	
McClurg's	
McGruers	
Methodist Trustees Building	187
Mid-City Plaza	193
Municipal Theatre	
Munster Chambers	98
Mutual Chambers	34
Napier Building	162
Napier Club	274
National Tobacco Co. Building	256
New Zealand Insurance	
Northe & Sons	178
NZ Shipping Co Building Ltd	
Olympic Properties (1936)	143
Olympic Properties (1949)	145
Parker's Chambers	13
Paxie's Building	47
Plaza Theatre (Former)	42
Post Office	51
Provincial Hotel	182
Public Trust Office	121
Ranui Flats	272
Readings Building	155
Rice's Building	211
Richardson's Building	254
Ringland's	74
Ritchie's	69
Ross & Glendinning Building	
Sainsbury Logan & Williams	
Scinde Building	

Self-Help Shoppers Fair Building	151
Singer Building	172
Smith & Chambers Building	147
T & G Building	226
Taradale Hotel (McDonalds)	248
Taradale Town Hall	246
Taylors Dry Cleaners	7
Telephone Exchange	81
Tennyson Chambers	133
Thorp's & Hay Buildings	18
Union Hotel	252
Waterworths	233
Welsford's	207



# ART DECO INVENTORY ALPHABETICAL DEMOLISHED LIST

Anderson & Hansen Motors
ANZ
Canning Loudon & Derry291
Commercial Bank of Australia
Cosmopolitan Club
Dalton Chambers
E & D Building294
Gospel Hall
HB Electric Power Board
Henry Williams
Mayfair Theatre
Napier Gas Company
National Bank
Norwich Union Insurance
Ozone Building
Peach's Garage
Sargood Son & Ewen
Simmonds Building
Smith Building
South British Insurance
Stewart Greer Motors
Thackeray House
UFS Dispensary
Williams & Kettle Building

## 1 Empire Hotel (Former)

Name of Building:	Empire Hotel (former)
Street Address:	11 Shakespeare Road
Legal Description:	PT TS 149
Architect:	Finch & Westerholm (Napier)
Builder:	Lovegrove Bros.
Date of completion:	1932 - reconditioned
Style:	Spanish Mission
Construction:	2 storey - reconditioned
Cost:	£4150 (contract)
Building Permits:	<ul> <li>1923 - reinstate &amp; alter Shakespeare Hotel, £1200</li> <li>1932 - reconditioning, £4150 with specifications</li> <li>1963 - additions &amp; alterations, £13700 with specifications</li> <li>1964 - glassing in roof garden</li> <li>1966 - additions of showers &amp; WCs, £1000</li> <li>1970 - additions, \$1800</li> <li>1983 - alterations, \$39 361 with specifications</li> <li>1993 - fit bar washer and sink bench in hotel</li> <li>See www.napierplanning.govt.nz (click 'property info' link)</li> </ul>
Original owner & Function:	PS Gleeson Hotel
Current owner & Function:	Singleton Investments Ltd Restaurant
Occupied by:	Hell's Pizza (part only)
Plans in existence:	<u>Building File 'X47'</u> 1932 - 3 sheets linen originals + 2 others 1954 - 1 sheet for alterations 1963 - 13 sheets 1966 - 2 sheets 1983 - 9 sheets <u>Natusch Partnership File_D/S Finch</u> 1932 - plans

## 1 Empire Hotel (Former)

Photo references:	<u>Art Deco Napier – 5<sup>th</sup> Edition</u> pg 56 – front & side elevations
	<u>Berry Library HB Museum</u> no.W51(a)&(b): 1931-32 rebuilding hotel
	<u>Daily Telegraph</u> 27/2/87 - hotel being waterblasted for repainting Carnival Issue
	<u>The Art Deco City – 4<sup>th</sup> Edition</u> Pg22
	<u>The New Napier – 2<sup>nd</sup> Edition</u> Pg39
	<u>Art DecoTrust:</u> 1989 - exterior of South side (colour)
Written references:	<u>Daily Telegraph</u> 9/4/31 - site cleanup begins
	Daily Telegraph 8/2/32 - tenders called for reconditioning building 22/8/32 – Reconstruction complete 3/10/33 – (P13) – photo: Modern offices 17/9/36 - (P10). Empire sold. Refer Air New Zealand, No. 33 Summer 1994, Page 50
Historical notes:	Rear section destroyed by fire in 1923 and rebuilt in 'Spanish Mission' style. Front section severely damaged in earthquake
	After the earthquake the hotel was at first thought to be beyond repair but the front was rebuilt in the same style at the rear portion
	Originally known as the 'Empire Hotel' renamed the 'Cabana Hotel' then the 'Shakespeare Hotel'. Was the 'Empire Hotel' up until the 1950's.
	1990 - repainted in a colourful scheme
District Plan:	Heritage Item Number 152 in Appendix 13

# 1 Empire Hotel (Former)



## 2 AMP Building

Name of Building:	AMP Building (Australian Mutual Provident Society)
Street Address:	1 Shakespeare Road
Legal Description:	Lots 3,5 & 6 DP 1112
Architect:	JA Louis Hay (Napier)
Builder:	
Date of completion:	1935
Style:	Chicago School/Prairie Style –has stylistic connections with the National Tobacco Co. Building (Art Nouveau, Louis Sullivan & rounded arches) and with the HB Museum (rounded arch).
Construction:	2 storeys - reinforced concrete
Cost:	
Building Permits:	1934 - specifications only 1937 - alterations, £244 specifications only 1969 - internal alterations, \$900 1971 - renovations, \$20 000 1974 - alterations, \$58 000 with specifications See <u>www.napierplanning.govt.nz</u> (click 'property info' link)
Original owner & Function:	AMP Offices
Current owner & Function:	Bruce Jans Offices
Occupied by:	Vacant (2004)
Historic Places Trust classification:	1
Plans in existence:	<u>Building File 'X614'</u> 1934 - 3 sheets original drawings (p&w) 1971 - plans 1974 - plans
	Natusch Partnership File D/S Hay 1938 - plans for alterations
	<u>D/S A2</u> 1967 - plans 1973 - plans 1992 - smoke lobby and fire escape

Photo references:	<u>Art Deco Napier- 5th Edition</u> pg 24,66-68 exterior & details, entrance & interior details
	<u>Berry Library HB Museum</u> 1930's - exterior, manager's office, general office Louis Hay Collection
	<u>The City Beautiful (HB Berry Memorial)</u> pg 46 1933 - perspective drawing of proposed building
	Daily Telegraph 1/6/85 - entrance
	<u>The Art Deco Architecture of Napier</u> 1981 - entrance on Shakespeare Road detail from Shakespeare Road facade pg 44 - whole building pg 45 - detail of statue, decorative panels flanking main arch
	pg 46 - main facade pg 47 - internal lintel above main doors, detail of ceiling panel pg 48 - alcove of the AMP
	<u>Art New Zealand</u> 1983 Summer issue Article by Peter Shaw - "Napier and the Chicago School" describes the building in detail
Written References:	Daily Telegraph 2/6/33 and 14/7/33 8/2/35 (P5) Australian directors to conduct opening
	Daily Telegraph 21/10/36 (P6) State Advances Corp to use AMP offices.
	Daily Telegraph 5/10/90 Art Deco Trust's hopes of acquiring building at nominal price disappointed by decision to sell at market value
	Louis Hay Architect. P48-53. (written). P49-50-51 (photos)

Historical notes: During World War II, the upper floor was occupied by the Army. After the war, it was occupied by the Rehabilitation Department.

1974 - building altered by AMP to give better access to tenanted spaces, some alterations to interior finishes, lower staircase repositioned, panelling removed, inner entrance doors replaced.

Original pendant light fittings in AMP space were removed some years earlier and some were acquired by local people.

Nov 1990 - Was to be sold at auction, however no sale resulted. AMP say they will not sell the building until a buyer with the interest of protecting and restoring the building can be found

1991 - Sold by AMP to Gerald Patterson then in October it was sold to AMP Building Partnership and tenanted by the law firm Callinicos Gallagher. They secured the original plans and complete full interior restoration with the aim of following original plans. Most restoration works completed by March 1993.

2004 - Property up for auction February 2004

Heritage Item number 151 in Appendix 13



District Plan:

## 3 Taylors Dry Cleaners

Name of building:	Taylors Dry Cleaners
Street Address:	2 Hastings Street
Legal Description:	Lot 6 DP 6356
Architect:	H Faulknor
Builder:	H Faulknor
Date of completion:	1935
Style:	Art Deco
Construction:	Single storey reinforced concrete
Cost:	£1668 (contract)
Building Permits:	1935 - garage, £1668 1952 - alterations for office, £150 1983 - shop alterations, \$9000 2002 – alterations to shop 2003 – additions top laundrette See <u>www.napierplanning.govt.nz</u> (click 'property info' link)
Original owner & Function:	Mr AA Hastings Garage (Kalafat Service Station)
	5 · · ·
Current owner & Function:	I & B Davidson Shop & Office
	I & B Davidson
Function:	I & B Davidson Shop & Office
Function: Occupied by:	I & B Davidson Shop & Office
Function: Occupied by: Plans in existence:	I & B Davidson Shop & Office Taylors Fabricare & Laundromat Berry Library HB Museum
Function: Occupied by: Plans in existence:	I & B Davidson Shop & Office Taylors Fabricare & Laundromat Berry Library HB Museum AD S #6 <u>Art Deco Trust</u>
Function: Occupied by: Plans in existence: Photo reference:	I & B Davidson Shop & Office Taylors Fabricare & Laundromat <u>Berry Library HB Museum</u> AD S #6 <u>Art Deco Trust</u> 1980's – exterior Daily Telegraph

# 3 Taylors Dry Cleaners





## 4 Abbott's Building

Name of Building:	Abbott's Building
Street Address:	6 - 18 Hastings Street
Legal Description:	Lot 5 DP 6356 Lots 1&2 DP 6096 Pt Lot 1 DP 2310 Lots 2 & 3 DP 6089
Architect:	JA Louis Hay/ DB Frame (Napier)
Builder:	
Date of completion:	1932
Style:	Art Deco (with FL Wright influence). The eyebrow and deep set vertical windows are common among Louis Hay facades, particularly note-worthy here because it is one of 4 buildings within one block that have these.
Construction:	2 storeys reinforced concrete Gabled roof - Corrugated Galvanised Iron with Art Deco skylights 6 shop fronts
Cost:	£8356
Building Permits:	1963 - alter shop front, £750 1994 – alteration to food service area See <u>www.napierplanning.govt.nz</u> (click 'property info' link)
Original owner & Function:	F Thorp & Abbott Estate Shops & Offices
Current owner & Function:	Thorp Frederick (Estate) Jnr Shops & offices
Occupied by:	
	Hi Fi Gallery Op Shop Arcadia
Plans in existence:	Op Shop

## 4 Abbott's Building


Photo references:	<u>Art Deco Napier – 5<sup>th</sup> Edition</u> pg 69- facade (colour)
	<u>Berry Library, HB Museum</u> 1933
	<u>The Art Deco City – 4<sup>th</sup> Edition</u> Pg 27
Written references:	<u>Daily Telegraph</u> 9/2/32 - tenders called for building 12/7/32 (P7) – details of building 5/8/32 – contract let
	Daily Telegraph 21/12/32 - building completed
Historic notes:	Originally copper window frames & shop frontages of sani-onyx
	Facade finished in yellow-tinted cement with ornament in green
	Only one original shop front now remains
District Plan:	Heritage Item Number 84 in Appendix 13



## 5 Former McKenzie's Building

Name of Building:	Former McKenzie's Building
Street Address:	24 Hastings Street
Legal Description:	Lots 3 & 4 DP 20353
Architect:	Holuman, Moses & Watkins (Auckland)
Date of completion:	1933
Style:	
Construction:	2 storeys reinforced concrete
Cost:	
Building Permits:	<ul> <li>1932 - building, specifications only</li> <li>1946 - alterations, £108 with specifications</li> <li>1960 - concrete dividing wall, £600 with specifications</li> <li>1968 - alter sign premises for Bon March, \$3954 with specifications</li> <li>1984 - subdivide between AdPlus (Herschell) &amp; Bon Marche (Hastings),</li> <li>\$12 000 with specifications</li> <li>See www.napierplanning.govt.nz (click 'property info' link)</li> </ul>
Original owner & Function:	Woollen Distributors Ltd Business premises
Current owner & Function:	J & C White Shop premises
Occupied by:	Vacant (2004)
Plans in existence:	Building File 'X121' 1932 - 3 sheets linen originals 1957 - 2 sheets for alterations 1960 - 1 sheet 1968 - 4 sheets 1984 - plan
	Building File 'X188' Contains some permits for McKenzie's 1946 - plan
Photo references:	<u>The New Napier – 2<sup>nd</sup> Edition</u> Pg 26
Written References:	Daily Telegraph 4/3/33 and 14/6/33
Historical notes:	McKenzie's was a show piece chain store with merchandise displayed on the wide counter tops, modelled on the Woolworth's stores.
District Plan:	Heritage Item Number 86 in Appendix 13

## 5 Former McKenzie's Building



#### 6 Parker's Chambers

Name of Building:	Parker's Chambers (note this is actually two buildings)
Street Address:	24A Hastings Street & 10 Herschell Street
Legal Description:	Lot 1 & Lot 2 DP 20353
Architect:	JA Louis Hay (Napier)
Builder:	WM Angus Ltd
Date of completion:	1929 - original building (Herschell Street end) 1931-32 – new building constructed (Hastings Street end)
Style:	Art Deco with FL Wright influence.
Construction:	2 storeys reinforced concrete with brick facing to the Herschell Street façade.
Cost:	£4000 (contract)
Building Permits:	1932 - building, £4000 1953 - fire reinstatement for Woollen Distributors specifications only 1974 - alterations for Bon Marche, \$10 900 extensions through to Herschell Street 1975 - alterations, \$14 800 See <u>www.napierplanning.govt.nz</u> (click 'property info' link)
Original owner & Function:	T Parker Business premises
Current owner & Function:	J & CL White for Hastings St E Trotter & J Webb for Herschell Street Shops & Offices
Occupied by:	Inhabit at Hastings Street and American Jazz Dance School at 10 Herschell Street
Historic Places Trust classifications:	2 for both properties
Plans in existence:	<u>Building File 'X188'</u> 1932 - 3 sheets including 1 original drawing 1953 - 1 sheet 1974 - 3 sheets
	<u>Natusch Partnership File_D/S Hay</u> 1932 - plans 1958 - plans for tenancy subdivision

#### 6 Parker's Chambers

Photo references:	<u>Daily Telegraph</u> 21/1/33 - exterior
	<u>Art Deco Napier – 5<sup>th</sup> Edition</u> pg 72- both facades
	<u>The City Beautiful (Berry Library, HB Museum)</u> pg 10, 1933 - Hastings Street facade
	<u>Art Deco Trust</u> 1989 - exterior (colour)
	<u>The New Napier - 2<sup>nd</sup> Edition</u> Pg32
	<u>The Art Deco City – 4<sup>th</sup> Edition</u> Pg25 – exterior Herschell Street
Written references:	Daily Telegraph 16/6/31 - tenders called for building
	<u>Daily Telegraph</u> 14/7/31 - contract let
	<u>Daily Telegraph</u> 17/10/31 - Hastings Street frontage completed 10/11/31
	<u>Daily Telegraph</u> 5/11/32 - building opened to the public
Historical notes:	Post-quake reconstruction reduced the Herschell Street building from original three storeys to two.
	Tom Parker (the original owner) was a Napier menswear retailer who gave the Tom Parker fountain to the city, and donated the flowering gum trees in Tom Parker Avenue after it was named after him.
	Hawke's Bay Museum has photos in the Louis Hay Collection illustrating the changes to these buildings resulting from the earthquake.
District Plan:	Heritage Item Number 113 under Herschell Street address Appendix 13.

#### 6 Parker's Chambers






## 7 Crombie Lockwood Building

Name of Building:	Crombie Lockwood Building
Street Address:	32 Hastings Street
Legal Description:	Lot 1 DP 8717 of TS 139
Architect:	Chrichton, McKay & Haughton (Wellington)
Builder:	Fletcher Construction Co.
Date of completion:	1933
Style:	Art Deco
Construction:	2 storeys - front reinforced concrete floor with steel frame, other walls reinforced concrete with brick panels, flat roof - concrete Ground floor - 18'6" stud, 6" reinforced concrete floor, plaster finish First floor - 10' stud, concrete floor
Cost:	£10 000
Building Permits:	<ul> <li>1933 - erect bank, £10 000 with specifications</li> <li>1954 - staff amenities, £995</li> <li>1954 - alterations, £250 with specifications</li> <li>1963 - alterations, \$3850 with specifications</li> <li>1965 - reroofing, \$555</li> <li>1974 - additions to 1st floor, \$41 150 with specifications</li> <li>1987 - internal alterations, \$9000, further alterations, \$30,000</li> <li>See www.napierplanning.govt.nz (click 'property info' link)</li> </ul>
Original owner & Function:	Bank of New South Wales Bank premises
Current owner & Function:	Colin Ian Crombie Offices
Occupied by:	Crombie Lockwood
Historic Places Trust classification:	2
Plans in existence:	<u>Building File 'X39'</u> 1933 - 11 sheets inc 2 originals (p&w) 1954 - 1 sheet 1963 - 6 sheets 1974 - 20 sheets 1987 - plans

## 7 Crombie Lockwood Building

	<u>Natusch Partnership File D/D B3</u> 1954/5 - plans 1975 - plans
Photo references:	<u>Berry Library HB Museum</u> pg 17 1932 - building under construction
	<u>Art Deco Trust</u> 1989 - exterior (colour)
Written references:	HB Museum Scrap Book 3 & 4
	<u>The New Napier – 2<sup>nd</sup> Edition</u> Pg 13
	<u>Daily Telegraph</u> 24/2/33 - tenders called for building 9/9/32, 8/12/32, 24/2/33, 27/4/33 and 2/6/33
Historical notes:	1984 - sold for \$125 000 1987 - building restored for Advisicorp 1988 -Advisicorp received Art Deco Trust Award for preserving building
District Plan:	Heritage Item Number 88 in Appendix 13



### 8 Thorp's & Hay Buildings

Name of Building:	Thorp's & Hay Buildings (note this is two separate buildings)
Street Address:	40 Hastings Street & 4 Herschell Street
Legal Description:	Lot 1 & 2 DP 6126
Architect:	JA Louis Hay (Napier)
Builder:	Fletcher Construction Co
Date of completion:	1932
Style:	Art Deco with FL Wright influence
Construction:	<b>Thorps</b> = 2 storeys reinforced concrete & brick roof - hipped, wood frame and CGI, 1 skylight, 1 strongroom (Herschell Street), and concrete floors <b>Hay</b> = Reinforced concrete with brick veneer on façade. Two stories with a third half storey which may have been added later.
Cost:	£2617 (Hastings St - reconstruction) £1897 (Herschell St - new building)
Building permits:	1932 - reinstate building, Hastings & Herschell, £5154 with specifications 1961 - recondition interior after fire, £899 1979 - alterations, \$2400 1985 - alterations for nightclub, \$4000 See <u>www.napierplanning.govt.nz</u> (click 'property info' link)
Original owner & Function:	F Thorp, shoe merchant/ Louis Hay, Architect Office (Hay) & shop (Thorps)
Current owner & Function:	Decocorp Holdings Ltd for Hastings Street, Louise Margaret Hay for Herschell Street Offices & shops
Occupied by:	NZ Insurance Thorp's Coffee Shop – downstairs Budge Drumming School - upstairs Photographers Studio
Historic Places Trust classification:	2 – for both properties
Plans in existence:	Building File 'X56' 1932 - 5 sheets 1961 - 1 sheet 1979 - plans

## 8 Thorp's & Hay Buildings

	<u>Herschell Street</u> 1932 - plans
	Building File 'X56' 1932 - 5 sheets
Photo references:	<u>Daily Telegraph</u> 21/1/33 - shop interior 1/10/32, 14/12/32, 15/12/32 and 28/2/33
	<u>Art Deco Napier – 5<sup>th</sup> Edition</u> pg 63 - Hastings Street facade pg 70 - Herschell Street facade
	<u>Art Deco Trust</u> 1989 - exterior (colour)
	<u>The New Napier – 2<sup>nd</sup> Edition</u> Pg 17 & 21
	<u>The Art Deco City – 4<sup>th</sup> Edition</u> Pg 26-27 – exteriors
	Berry Library (HB Museum) Photo in the Hay collection
	Louis Hay Architect Hay Building
Written references:	Daily Telegraph 10/11/31, 16/6/32, 8/7/32 8/6/32 - tenders called for both buildings
	Daily Telegraph 14/12/32 - building opening in next few days, description of interior & exterior
Historical notes:	1932 - buff & brown finish 1992 - facade restored 1994 - shop upgraded & given Deco treatment 1994 - floodlights installed
	The shoe shop (Hastings Street) operated from before the earthquake until the early 1990's – a Napier institution. It then became a coffee house when the shoe shop closed. The Hay Building is one of three reconstruction buildings by Hay with brick veneer facades. The brick was used over reinforced concrete. The emblem on the façade containing the date was copied from one that Frank Lloyd Wright used on some of his early 20 <sup>th</sup> century buildings.
District Plan:	Heritage Item Number 90 (under Hastings Street address not Herschell address) in Appendix 13

## 8 Thorp's and Hay Buildings



# 8 Thorp's and Hay Buildings



## 9 Cox's Building

Name of Building:	Cox's Building
Street Address:	46 Hastings Street
Legal Description:	Pt TS 138
Architect:	C Tilleard Natusch & Sons (Napier)
Builder:	N Cole
Date of completion:	1932
Style:	Art Deco
Construction:	Wall - reinforced concrete and brick panels, concrete roof Ground floor, 14'6" stud, concrete floor
Cost:	£1400 (contract)
Building permits:	1932 - reinstate building, £1400 1985 - alterations, \$4000 See <u>www.napierplanning.govt.nz</u> (click 'property info' link)
Original owner & Function:	G Cox Shop & office
Current owner & Function:	JP Matthews & JP Palairet Shop
Occupied by:	Neals Outdoor Store
Plans in existence:	Building File 'X55' 1932 - 14 sheets
	<u>Natusch Partnership File D/S C9</u> 1932 - plans
Photo references:	Daily Telegraph 21/1/33 - Cox's shop front
	<u>Art Deco Trust</u> 1989 - exterior (colour)
Written references:	Daily Telegraph 10/11/31, 16/6/32, 8/7/32, 7/10/32, and 28/10/32 - Cox's store opens
Historical notes:	1932 - George Cox & F Thorp co-operated in the design & layout of their adjoining premises 1946 - G Cox sold to WR Woods, £5000 Occupied in the 1950-60's by Natusch & Sons Architects
District Plan:	Heritage Item Number 91 in Appendix 13

# 9 Cox's Building



### 10 Holland's

Name of Building:	Holland's
Street Address:	48 Hastings Street
Legal Description:	Pt TS 138
Architect:	Arthur Marshall (in the office of EA Williams, Napier)
Builder:	Fletcher Construction Co.
Date of completion:	1932
Style:	Spanish Mission
Construction:	2 storeys reinforced concrete with lean-to roof Ground floor - 14' stud, concrete floor 1st floor - 9' stud, wood floor
Cost:	£1357 (contract)
Building permits:	<ul> <li>1932 - erect building, £1357 with specifications</li> <li>1951 - alterations, £683</li> <li>1970 - alterations</li> <li>1978 - replace shopfront, \$1800</li> <li>1989 - alterations to dental surgery, \$49 000</li> <li>See www.napierplanning.govt.nz (click 'property info' link)</li> </ul>
Original owner & Function:	McLernon Estate Shop & offices
Current owner & Function:	Barrie J Russell Shop & offices
Occupied by:	The Sunglass Cellar
Plans in existence:	Building File 'X125' 1989 - 3 sheets 1970 - 3 sheets <u>Natusch Partnership File D/S MC3</u> 1932 - plans, D/S A6 1951, 1958, 1970 plans
Photo references:	<u>Art Deco Napier – 1<sup>st</sup> Edition</u> pg 67- 1987 - balcony <u>Art Deco Trust</u> 1989 - exterior (colour) <u>The New Napier –2<sup>nd</sup> Edition</u> Pg 17

Written references: Daily Telegraph 16/6/32 8 & 9/7/32 - tenders call for building

> Daily Telegraph 17/8/32 - contract let

Historical notes: Built by McLernon estate for occupation by Azzopardi & Holland

1991 - entranced closed off and turned into a display window, echoing shape of original entrance (Natusch Partnership)

When Tennyson Street was widened, this reduced the size of the corner site. As corner sites are valuable, the boundaries were adjusted so that the next site (this one) became narrow.

District Plan: Heritage Item Number 92 in Appendix 13



### 11 Former Robert Holt Building

Name of Building:	Former Robert Holt Building
Street Address:	52 Hastings Street, 17, 21, 23 Tennyson Street
Legal Description:	Pt TS 138
Architect:	R Holt & Sons Ltd (Napier)
Builder:	R Holt & Sons Ltd (Napier)
Date of completion:	1933
Style:	
Construction:	walls - reinforced concrete roof - hipped timber frame and CGI 2 shop fronts with suspended verandahs Basement - 8' stud, concrete floor Ground floor - 14'stud, wood floor, subdivided into 2 shops 1st floor - 10'6" stud wood floor
Building permits:	1933 - building, specifications only See <u>www.napierplanning.govt.nz</u> (click 'property info' link)
Original owner & Function:	R Holt Building supplies retail up until 1960's
Current owner & Function:	Barrie J Russell Shops & offices
Occupied by:	Russel Swain Optometrist – Hastings Street Bishop & Kay - Dental Centre - upstairs The Sunglass Cellar – Tennyson Street Di's Hair Design – Tennyson Street Detour – Tennyson Street
Plans in existence:	<u>Building File 'X82'</u> 5 sheets original drawings
Photo references:	
Historical notes:	1933 - Iand only R Holt & Sons to R Holt 1951 - sold to Tennyson buildings Ltd, £7000
	1991 - shop remodelled and given entrance to match window of Holland's building
District Plan:	Heritage Item Number 93 in Appendix 13

# 11 Former Robert Holt Building





#### 12 Masonic Hotel

Name of Building:	Masonic Hotel
Street Address:	64-74 Hastings Street, 2 Tennyson Street
Legal Description:	Pt TS 173 & TS 172
Architect:	Prouse & Wilson (designed by Norman Wilson)
Builder:	Edwards Construction Co
Date of completion:	1932
Style:	Art Deco
Construction:	2 storey reinforced concrete hipped roof, timber frame New window in East facade, door in South facade 7'6", 15', 10'6" stud respectively - ornate ceiling scotias
Cost:	£41 000
Building permits:	<ul> <li>1931 - temporary hotel, £2000</li> <li>1932 - build hotel, £42 000</li> <li>1955 - new roof, £4500</li> <li>1970 - alter shop entrance, \$786</li> <li>1972 - kitchen alterations, new boiler, \$4000 with plan</li> <li>1975 - renovate toilets, \$1997 with spec</li> <li>1976 - construct laundry, \$4355</li> <li>1976 - alterations to public bar, \$9998 with specifications</li> <li>1978 - alterations accommodation areas, \$20000 with plan</li> <li>1979 - alter bedrooms to private facilities rooms &amp; temporary kitchen - \$80 150 with specifications</li> <li>1980 - alterations, \$150 000 for Cobb &amp; Co with specifications</li> <li>1990 - alterations to bar, \$192,000</li> <li>See www.napierplanning.govt.nz (click 'property info' link)</li> </ul>
Original owner & Function:	J Vigor Brown Hotel & shops
Current owner & Function:	Anca Properties Ltd Hotel & shops
Occupied by:	Masonic Hotel Beattie & Forbes bookshop Breakers Bar Rosie O'Grady's Bar
Historic Places Trust classification:	2

#### 12 Masonic Hotel

Plans in existence:	<u>Building File 'X132'</u> 1932 - 19 sheets of plans, originals but most are faded 1976 - 4 sheets alterations 1979 - 10 sheets alterations for C & C (stage 1) 1980 - 30 sheets alterations for C & C (stage 2) 1990 - 8 sheets and engineers drawings <u>Natusch Partnership File D/S M6</u> 1961 - 1-4 alterations plans
Photo references:	<u>Berry Library HB Museum</u> 1937 - east facade
	<u>Art Deco Napier – 5<sup>th</sup> Edition</u> pg 42-43- exterior & details of verandah & parapet
	<u>The HB Earthquake – 2<sup>nd</sup> Edition</u> Pg42
	<u>Daily Telegraph</u> 21/1/33 - sports shop in Masonic building - exterior facade, also a photo of the parade showing the Masonic
	<u>Daily Telegraph</u> October 1986 - "Hawkes Bay Highlights" (colour) - Masonic leadlight and parapet
	Daily Telegraph 15/12/90 - interior of 'Freemans'
	<u>The Art Deco City – 4<sup>th</sup> Edition</u> Pg 7 – front elevation and detail
Written references:	Daily Telegraph 15/2/32 - tenders called for hotel 24/2/33 - opening planned for March 4 other references–13/4/32, 19/4/32, 20/4/32, 9/5/32, 21/9/32, 12/10/32, 15/12/32, 22/12/32, 7/1/33. 4/3/33 17/7/36 & 4/1/39
Historical notes:	Original finish pure white with lettering on Parade elevation picked out in black, decoration on other facades (including parapets) in pale mauve . Queen Elizabeth II stayed at the Masonic during her 1953/4 Royal Tour. Originally designed to take another floor. 1979-80 - mock colonial renovations altered interior beyond recognition but were all removable. Nov 1990/92 bars remodelled into 'Freemans' with Art Deco theme at total cost of \$330 000
District Plan:	Heritage Item Number 96 in Appendix 13

#### 12 Masonic Hotel





### 13 ASB Bank

Name of Building:	ASB Bank
Street Address:	100 Hastings Street
Legal Description:	Lot 1 DP 24894
Architect:	Crichton, McKay & Haughton (Wellington)
Builder:	
Date of completion:	1932
Style:	Stripped Classical with Maori motifs
Construction:	Single storey, reinforced concrete Kowhaiwhai pattern in red, black & white forms a freeze around the top of the wall & ceiling bays Flanking the entrance are 2 corbels representing "the wealth of the tribe" Triangular deco patterns mark the top of the windows outside combining Maori decoration with deco patterns
Cost	
Building permits:	1962 - alterations, £2651 with specifications 1964 - alterations & additions, £45 483 1981 - alterations, \$59 768 with specifications 1983 - addition of awning, \$39 000 with specifications See <u>www.napierplanning.co.nz</u> (Click 'property info' link)
Original owner & Function:	Bank of New Zealand Bank premises
Current owner & Function:	Law Investments Ltd Bank premises
Occupied by:	ASB Bank
Historic Places Trust classification:	1
Plans in existence:	<u>Building File 'X38'</u> 8 sheets original 1932 plans (p&w) 1963 - 22 sheets 1981 - 9 sheets 1983 - 5 sheets

Photo references:	<u>Berry Library HB Museum</u> 1930's - exterior
	<u>Art Deco Napier – 5<sup>th</sup> Edition</u> pg 21, 74-75 -details of facade decoration (colour)
	<u>The Art Deco Architecture of Napier 1981</u> pg 50 -Whole building without verandah pg 51 -Detail of Maori motifs above main entrance, the ceiling pg 52 -Detail of a ceiling panel pg 53 -Head of a column, detail of a window design, Maori motif on internal wall
	Daily Telegraph "HB Highlights" October 1986 -Ceiling panels showing Maori borders and octagonal glass windows
	Art Deco Trust ceiling decoration
	<u>The New Napier – 2<sup>nd</sup> Edition</u> Pg 3 & 13
	<u>The Art Deco City – 4<sup>th</sup> Edition</u> Pg 19
Written references:	<u>Daily Telegraph</u> 20/09/32 - tenders called for new bank 9/9/32, 6/2/33, 22/7/33
	<u>NZ Historic Places</u> No. 31, December 1990 pg 5-8 -comment on Maori decorative features on interior & exterior - photos
Historical notes:	Bill Couch, a draughtsman working on the 1932 plans, was probably responsible for much of the ornamentation including the friezework.
	August 1990 received merit award from Art Deco Trust
	12 or 14 plasterers worked for a month or more on decorative features
	1992 -Modern verandah removed and interior restored with entrance modified for handicapped access and to provide secure room for automatic tellers
District Plan:	Heritage Item Number 97 in Appendix 13

### 13 ASB Bank





#### 14 Mutual Chambers

Name of Building:	Mutual Chambers
Street Address:	108 & 110 Hastings Street
Legal Description:	Pt TS 271
Architect:	Finch & Westerholm (Napier)
Builder:	AB Davis & Son Ltd
Date of completion:	1930 - original building 1934 - reconditioned
Style:	
Construction:	2 storeys, reinforced concrete
Cost:	£2774
Building permits:	1934 - reconditioning, £2774 with specifications 1946 - alterations, £215 with specifications 1965 - alterations, £300 See <u>www.napierplanning.govt.nz</u> (click 'property info' link)
Original Owner 8	
Original Owner & Function:	
0	Norshka Holdings Limited Shops & offices
Function: Current owner &	
Function: Current owner & Function:	Shops & offices
Function: Current owner & Function: Occupied by:	Shops & offices Ocean of Gifts (shop) <u>Building File 'X143'</u> 1934 - 7 sheets for reconditioning Finch & Westerholm
Function: Current owner & Function: Occupied by:	Shops & offices Ocean of Gifts (shop) <u>Building File 'X143'</u> 1934 - 7 sheets for reconditioning Finch & Westerholm 1965 - alterations Stirling Sports shopfront - 2 sheets <u>Natusch Partnership File D/S Finch</u>
Function: Current owner & Function: Occupied by: Plans in existence:	Shops & offices Ocean of Gifts (shop) <u>Building File 'X143'</u> 1934 - 7 sheets for reconditioning Finch & Westerholm 1965 - alterations Stirling Sports shopfront - 2 sheets <u>Natusch Partnership File D/S Finch</u> 1934 - plans <u>Art Deco Trust</u>
Function: Current owner & Function: Occupied by: Plans in existence: Photo references:	Shops & offices Ocean of Gifts (shop) <u>Building File 'X143'</u> 1934 - 7 sheets for reconditioning Finch & Westerholm 1965 - alterations Stirling Sports shopfront - 2 sheets <u>Natusch Partnership File D/S Finch</u> 1934 - plans <u>Art Deco Trust</u>

#### **14 Mutual Chambers**



## 15 McClurg's

Name of Building:	McClurg's
Street Address:	116 Hastings Street
Legal Description:	Pt TS 272
Architect:	C Tilleard Natusch & Sons (Napier)
Builder:	Fletcher Construction Co.
Date of completion:	1932
Style:	Art Deco
Construction:	2 storeys, reinforced concrete
Cost:	£2780 (contract)
Building permits:	1932 - building, £2780 with specifications 1939 - shop premises converted to flat See <u>www.napierplanning.govt.nz</u> (click 'property info' link)
Original owner & Function:	Mrs K Condon Shop & office
Current owner & Function:	Allan McClurg Jewellers premises
Occupied by:	David McClurg
Plans in existence:	Building File 'X57' 1932 - 6 sheets
	<u>Natusch Partnership File D/S C7</u> 1932 - plans 1961 - reroofing plans 1973 - alteration plans
Photo references:	<u>Daily Telegraph</u> 21/1/33 - exterior facade
	<u>Art Deco Trust</u> 1989 - exterior (colour)
	<u>The New Napier – 2<sup>nd</sup> Edition</u> Pg 31
Written references:	Daily Telegraph 12/8/32 - building completed, detailed description of interior 14/4/32, 15/6/33

Historical notes:

1932 - shop frontage in grey & black marble 1993 - shop refurbished (Natusch partnership)

District Plan:

Heritage Item Number 99 in Appendix 13





### 16 Jessica's (Former Bestalls Building)

Name of Building:	Jessica's (Former Bestalls Building)
Street Address:	134 Hastings Street
Legal description:	DP 1379 Pt TS 272
Architect:	Stanley Fearn
Builder:	Holder Bros
Date of completion:	1932
Style:	Art Deco
Construction:	Single storey, reinforced concrete
Cost:	£3078 (contract)
Building permits:	1932 - building, £3078 with specifications See <u>www.napierplanning.govt.nz</u> (click 'property info' link)
Original owner & Function:	J Higgins Estate Shop & office
Current owner & Function:	Jessica Enterprises Ltd Shop & office
Occupied by:	Current owner
Plans in existence:	Building File 'X99' 1932 - 3 sheets
Photo references:	Berry Library HB Museum photo of original colour treatment #851 1932 - building just completed #661 1933 - shop front
	<u>Daily Telegraph</u> 21/1/33 - Exterior facade
	<u>Art Deco Trust</u> 1930's - facade
	<u>The New Napier – 2<sup>nd</sup> Edition</u> Pg 33
Written references:	Daily Telegraph 30/3/32 - tenders called for building other references – 8/3/32 & 4/5/32

#### 16 Jessica's (Former Bestalls Building)

Historical notes:

District Plan:

Originally occupied by Bestall's Shop floor rose in three levels from Hastings Street (Photos at HB Museum)

1993 - Interior upgraded with advice form Art Deco Trust

Heritage Item Number 102 in Appendix 13





## 17 Haynes

Name of Building:	Haynes
Street Address:	136 Hastings Street
Legal Description:	Pt Lot 12 DDP 33
Architect:	JA Louis Hay
Builder:	Suburban Land & Construction Co.
Date of completion:	1933
Style:	Art Deco
Construction:	Single storey, reinforced concrete & brick
Cost:	£3205 (contract)
Building permits:	1933 - building, £3205 with specifications 1967 - alterations, £400 with specifications 1987 - steel portal frames installed, \$1000 See <u>www.napierplanning.govt.nz</u> (click 'property info' link)
Original owner & Function:	Haynes Butchery
Current owner & Function:	Waiapu Trustees Office
Occupied by:	Public Trust
Plans in existence:	<u>Building File 'X85'</u> 1932 - 3 sheets original drawings (p&w) with 2 other sheets 1967 - 1 sheet 1987 - plan
	<u>Natusch Partnership File D/S Hay</u> 1932 - plans
Photo references:	<u>Art Deco Napier – 5<sup>th</sup> Edition</u> pg 69 - detail of relief panel on facade
	<u>Art Deco Trust</u> 1989 - exterior (colour)
	<u>The New Napier – 2<sup>nd</sup> Edition</u> Pg 35
Written references:	<u>Daily Telegraph</u> 8/12/32 - tenders called for building 11/5/33

Historical notes:

1993 - shop front replaced with modern 'Art Deco' design

District Plan:

Heritage Item Number 103 in Appendix 13





## 18 Plaza Theatre (Former)

Name of Building:	Plaza Theatre (Former)
Street Address:	142-146 Hastings Street
Legal description:	Lot 1 DP 1957
Architect:	Llewellyn & Williams (Wellington) Scaton Saldden & Pavitt (Engineers - Wellington)
Builder:	Fletcher Construction Co
Date of completion:	1932
Style:	Art Deco
Construction:	Wall - reinforced concrete with riveted steel frame Roof - flat and gable (bitumen and fibro-cement)
Cost:	£10 300 (contract)
Building permits:	<ul> <li>1947 - shop renovations, £300</li> <li>1957 - renovations auditorium reinstatement, £750</li> <li>1960 - alterations, building reinstated &amp; modernised after fire</li> <li>\$18 000, total with specifications</li> <li>1983 - shop alterations</li> <li>1986 - shop alterations</li> <li>See www.napierplanning.govt.nz (click 'property info' link)</li> </ul>
Original owner & Function:	Napier Theatre Co Cinema
Current owner & Function:	Good Company (HB) Ltd Youth Centre
Occupied by:	State of It Youth Shops (Deli & Card Shop)
Plans in existence:	<u>Building File 'X183'</u> 1932 - 10 sheets original drawings 1947 - plan 1957 - 3 sheets 1960 - approximately 40 sheets 1983 - plans
Photo references:	Berry Library HB Museum 1950's - Hastings Street showing cinema <u>The Art Deco Architecture of Napier</u> pg 34 -1981 - detail of the top of the picture theatre

#### 18 Plaza Theatre (Former)

<u>Art Deco Trust</u> 1989 - exterior (colour)

 Written references:
 Daily Telegraph

 25/2/32 - The structure will be a monolith - boxlike & bound together so firmly that it would roll on its side before collapsing

 Daily Telegraph

 10/3/32 - tenders called for theatre

 25/8/32 - contract let

Daily Telegraph 21/10/32, 2/12/32, 10/1/33, 10/3/33 and 22/3/33

Historical notes:

1930's - buff exterior was floodlit
1933 - original name 'Plaza Theatre'
1939 - renamed 'Regent Theatre'
1960 - renamed 'Odeon Theatre'
1990 - building still on the market after 12 months
1991 - remodelled by Frivs for Theatre/Restaurant

Building was burnt in 1944 and the auditorium remained open to the sky from 1944 to 1960.

District Plan: Heritage Item Number 104 in Appendix 13




## 18 Plaza Theatre (Former)



### 19 Callinicos Building

Name of building:	Callinicos Building
Street Address:	158 Hastings Street
Legal description:	Lot 1 DP 6719
Date of completion:	1932
Style:	Art Deco (Greek Motif on front elevation related to the owners nationality)
Construction:	Single storey, reinforced concrete
Cost:	
Building permits:	1961 - shop alterations, £500 + plan 1967 - alter shopfront, \$234 1979 - addition, \$500 + plan See <u>www.napierplanning.govt.nz</u> (click 'property info' link)
Original owner & Function:	Callinicos Business premises & shop
Current owner & Function:	Lemur Holdings Ltd Shops
Occupied by:	Red Carpet Casino & Bar
Plans in existence:	
Photo references:	<u>Daily Telegraph</u> 'HB Highlights 1986' -facade motif
	<u>Berry Library HB Museum</u> 1930's - Hastings Street showing building
	<u>The New Napier – 2<sup>nd</sup> Edition</u> Pg 34
	<u>Art Deco Trust</u> 1930s - Original interior
Written references:	Daily Telegraph 27/6/33
Historical notes:	
District Plan:	Heritage Item Number 106 in Appendix 13

# 19 Callinicos Building



## 20 Paxie's Building

Name of Building:	Paxie's Building
Street Address:	180 & 184 Hastings Street
Legal Description:	Lot 19 DP 33
Architect:	Finch & Westerholm (Napier)
Builder:	
Date of completion:	1932
Style:	Spanish Mission
Construction:	Single storey, reinforced concrete
Cost:	£2442
Building permits:	1932 - erect building, £2442 + specifications 1949 – alterations 1996 – demolish & erect new fence See <u>www.napierplanning.govt.nz</u> (click 'property info' link)
Original owner & Function:	Paxie Business premises & shop
Current owner & Function:	Andrew Paxie Shop & office
Occupied by:	Paxie's Restaurant Tudor Antiques
Historic Places Trust classification:	2
Plans in existence:	<u>Building File 94-03-180</u> 1932 - 2 sheets, one in Town Planning Department
	1959 - alter shopfront, £300 1971 - repair restaurant, \$12 840
Photo references:	1959 - alter shopfront, £300
Photo references:	1959 - alter shopfront, £300 1971 - repair restaurant, \$12 840 Daily Telegraph
Photo references: Written references:	1959 - alter shopfront, £300 1971 - repair restaurant, \$12 840 <u>Daily Telegraph</u> 21/1/33 - restaurant interior <u>Art Deco Trust</u>
	<ul> <li>1959 - alter shopfront, £300</li> <li>1971 - repair restaurant, \$12 840</li> <li><u>Daily Telegraph</u></li> <li>21/1/33 - restaurant interior</li> <li><u>Art Deco Trust</u></li> <li>1989 - exterior (colour)</li> <li><u>Daily Telegraph</u></li> </ul>

## 20 Paxie's Building



### 21 Former Northe's Building

Name of Building:	Former Northe's Building
Street Address:	192 Hastings Street
Legal Description:	Lot 1 DP 6110
Architect:	LG West, Son & Hornibrook
Builder:	
Date of completion:	1932
Style:	Art Deco
Construction:	Single storey, reinforced concrete
Cost:	£1331 (contract)
Building permits:	1970 - parade facade altered 1986 - shop alterations, plate glass front installed 1986 - new shop verandah, \$16 500 See <u>www.napierplanning.govt.nz</u> (click 'property info' link)
Original owner & Function:	R Northe & Sons Building supplies retail & office
0	
Function: Current owner &	Building supplies retail & office DS & EJ Padfield
Function: Current owner & Function:	Building supplies retail & office DS & EJ Padfield Shops & offices Australian Guarantee Corporation NZ Ltd Atlantic & Pacific Travel L McConie JG & MM MacKereth
Function: Current owner & Function: Occupied by:	Building supplies retail & office DS & EJ Padfield Shops & offices Australian Guarantee Corporation NZ Ltd Atlantic & Pacific Travel L McConie JG & MM MacKereth Music & Book Exchange <u>Building File X '182'</u> 1932 - 4 sheets

Historical notes:

3/1/1986 - sold for \$350 000 December 1986 - sold for \$619 000

Hastings Street facade covered by mirror glass verandah but the Marine Parade façade has the same design as this is behind the mirrors. The mirror glass was added by the Hogg Brothers for AGC Finance.

District Plan:

Heritage Item Number 108 in Appendix 13



### 22 Post Office

Name of Building:	Post Office
Street Address:	1 Dickens Street
Legal Description:	Lot 1 DP 6129
Architect:	J T Mair (Government Architect, Wellington)
Builder:	WM Angus Ltd
Date of completion:	1930 - damaged by fire in earthquake 1932 - reconditioned
Style:	Stripped Classical (original façade)
Construction:	3 storeys – stone facing (originally clad in Oamaru stone on the 1 <sup>st</sup> and 2 <sup>nd</sup> floors with Coromandel granite on the ground floor).
Cost:	£22,000
Building permits:	1988 - alterations to 1st floor, \$96 000 + plan 1989 - alterations and structural upgrading ground floor, \$227,388 with specifications See <u>www.napierplanning.govt.nz</u> (click 'property info' link)
Original owner & Function:	New Zealand Government Offices and business premises
Current owner & Function:	Moth Ltd Business premises
Occupied by:	Post Shop Workforce Consultants – upstairs Kiwi Bank
Historic Places Trust classification:	2
Plans in existence:	Building File 1988-89 - 29 sheets of plans
Photo references:	Berry Library HB Museum # 1412 - 1930 - Post Office # 5716 - facade
	<u>The City Beautiful 1933</u> Pg 66
	Daily Telegraph 21/1/33 - Exterior facade

### 22 Post Office

Written references:	<u>Daily Telegraph</u> 6/8/32 - Post office re-opens Other references 29/7/31, 1/8/31, 5/5/32, 17/6/32, 6/7/32, 25/7/32, 18/8/32, 7/1/33 and 16/2/33
Historical notes:	The Post Office was one of the few buildings that survived the 1931 earthquake but was gutted by fire
	Around the 1950's the Oamaru stone was removed (as it was becoming dislodged). It was plastered to give it a 'modern' look and new windows and a verandah were added in the 1980's.
District Plan:	Heritage Item Number 32 Appendix 13



## 23 Hyde's Building

Name of building:	Hyde's Building
Street Address:	141-145 Hastings Street
Legal Description:	Lot 1 DP 17553
Architect:	Finch & Westerholm (Napier)
Builder:	Holder Bros.
Date of completion:	1932
Style:	Spanish Mission
Construction:	2 storeys, reinforced concrete
Cost:	£2489 (contract)
Building permits:	1932 - building, £2489 with specifications 1966 - new shop front, £400 1971 - new shop front, \$1300 1972 - alterations, \$800 See <u>www.napierplanning.govt.nz</u> (click 'property info' link)
Original owner & Function:	E Hyde Shops & barber's rooms
Current owner & Function:	M F Wilson (145)/ Presage Ltd (143)/ PE Williams (141) Shops & offices
Occupied by:	Odeon Pharmacy/Prosecution Services/Workforce Consultants
Plans in existence:	Building File 1932 - 1 sheet of drawings on linen 1966 - several sheets Natusch Partnership File D/S Finch
Photo references:	1931 - plans <u>Berry Library HB Museum</u> # 659 - 1933 - exterior # 666 - 1936 - interior Hyde's Salon # 658 & 663 - 1930's - Ellerm's Pharmacy shop front & interior <u>The New Napier – 2<sup>nd</sup> Edition</u> Pg 24-25
Written references:	<u>The City Beautiful 1933</u> Pg 16 <u>Daily Telegraph</u> 2/2/32 tenders called for building other references – 10/11/31, 3/2/32 & 5/7/32

### 23 Hyde's Building

Historical notes: Facade of buff-tinted plaster with green window frames, green & white eaves. Shop frontage of green/grey terazzo marble & oak panelling

District Plan:

Heritage Item Number 105 in Appendix 13.



#### 24 Bennett's

Name of Building:	Bennett's
Street Address:	131-139 Hastings Street
Legal Description:	Lot 25 DDP33
Architect:	HA Westerholm (Napier) 1929
Builder:	WM Angus 1931 - also built 1929
Date of completion:	Reinstated after 1931 earthquake & fire
Style:	Stripped Classical
Construction:	3 storeys, reinforced concrete hipped roof, timber & iron aluminium shop fronts
Cost:	Approximately £2000 (contract)
Building permits:	1968 - minor alterations See <u>www.napierplanning.govt.nz</u> (click 'property info' link)
Original owner & Function:	BM Bennett Shops & offices
Current owner & Function:	Bennett Building Trust Shops & offices
Occupied by:	AMI Insurance NZ Law
Historic Places Trust classification:	2
Plans in existence:	<u>Building File</u> 1928 - 2 sheets of preliminary drawings 1931 - 1 sheet 1977 - 2 sheets
Photo references:	<u>Art Deco Trust</u> 1989 - exterior (colour)
	<u>The New Napier – 2<sup>nd</sup> Edition</u> Pg 35
Written references:	Daily Telegraph 16/6/31 - contract for reinstatement let other references – 1/8/31 & 28/9/31

Historical notes: Decorative details at corners are 'akrotiri', Greek symbol of abundance

This was one of Napier's earthquake survivors. The client, Harold Bennett had visited San Francisco following that city's earthquake in 1906, and he wanted to own a building that would not collapse should an earthquake occur in Napier. The result was the first NZ building designed with a floating foundation. The building was unscathed after the 1931 earthquake, although post-earthquake fires swept through the building.

In 2002 the ground floor was refitted for AMI Insurance in a stripped classical style.

District Plan: Heritage Item Number 101 in Appendix 13



# 25 Farmers (Former Blythe's Building)

Name of Building:	Farmers (Former Blythes Building)
Street Address:	129 Hastings Street & 65 Emerson Street
Legal Description:	Lot 5 DP 1211 & Lot 1 DP 6120
Architect:	C Tilleard Natusch & Sons, Blythes (Napier)
Builder:	WM Angus Ltd - Blythes
Date of completion:	1933 (reconstruction)
Style:	Classical revival
Construction:	
Cost:	Blythes - £10 372 (contract)
Building permits:	<ul> <li>1932 - building for RB Holt on his drawings, £6157 with specifications</li> <li>1932 - Blythes reconstruction, 10 372 pounds + specifications</li> <li>1940 - alterations, 330 pounds + specifications</li> <li>1944 - alterations to above building - specifications only</li> <li>1953 - 1956 - plans and specifications for alterations to</li> <li>Blythes apparently not carried out, internal and facade</li> <li>1968 - alter shop front of Blythes, \$10 000</li> <li>1983 - addition, \$5000 + plan</li> <li>See www.napierplanning.govt.nz (click 'property info' link)</li> </ul>
Original owner & Function:	Blythes, RB Holt Drapers & furniture dealers
Current owner & Function:	Hawkes Bay (Unlimited Potential) Ltd Department store
Occupied by:	Farmers
Historic Places Trust classification:	2

# 25 Farmers (Former Blythe's Building)

Plans in existence:	<u>Building File 'X52'</u> 1932 - plans for RB Holt, plans for Blythes 1940 - 1 sheet shop plans 1944 - 1 sheet shop alterations 1952 - 3 sheets office alterations to Blythes 1966 - 4 sheets for new frontage' 'Wright and Stevenson' 1968 - plans for removal of liftwell
	<u>Natusch Partnership File D/S B6</u> 1932 - plans 1953 - alteration plans
	D/S H5 1968-74 - alteration plans
Photo references:	<u>The City Beautiful</u> pg 12 -1933 - exterior
	<u>Berry Library HB Museum</u> 1930's - exterior
	<u>Art Deco Trust</u> 1989 - exterior Hastings Street (colour)
	<u>The New Napier 2<sup>nd</sup> Edition</u> Pg 22-23
Written references:	Daily Telegraph 12/5/32 - tenders called for Blythes 20/1/33 - Blythes opened, detailed description of building other references – 10/11/31, 27/7/32, 11/10/32, 15/10/32, 20/1/33 and 9/2/33
Historical notes:	1966 - upper facade covered over with aluminium claddings
	1994 - claddings removed, facade restored & 'Blythes Building' painted on facade
	Commemorative plaque installed in 1994
District Plan:	Heritage Item Number 100 in Appendix 13



25 Farmers (Former Blythe's Building)

#### 26 Criterion Hotel

Name of Building:	Criterion Hotel
Street Address:	8 Market Street, 48 Emerson Street
Legal Description:	Lot 1 DP 20497
Architect:	EA Williams (Napier)
Builder:	WM Angus
Date of completion:	1932
Style:	Spanish Mission
Construction:	2 storeys, reinforced concrete, hipped roof Interior: Stairwell includes stained glass window showing stylised Norfolk pine
Cost:	£18 500 (contract)
Building permits:	<ul> <li>1931 - temporary hotel, £343</li> <li>1932 - building £18 500 with specifications</li> <li>1961 - shop construction, £160</li> <li>1964 - alterations to bars &amp; entrance, new lounge bar, £925</li> <li>with specifications</li> <li>1968 - alteration to shop, \$690</li> <li>1969 - alteration to shop, \$1200 with specifications</li> <li>1972 - alter private bar, \$3871 with specifications</li> <li>1976 - alterations to ground floor, \$9000</li> <li>1981 - alterations, \$1000</li> <li>1984 - reinstate fire damage, \$32 000 with specifications</li> <li>1985 - installation of satellite dish, with specifications</li> <li>1986 - alter front entrance, \$4000</li> <li>1990 - reinstate fire damage, \$169 000 with specifications, refurbish hotel, \$313 000, with preliminary specifications</li> <li>See www.napierplanning.govt.nz (click 'property info' link)</li> </ul>
Original owner & Function:	A syndicate of local businessmen Hotel
Current owner & Function:	Prestige Consulting Group & E & M Beddoes (Backpackers) Backpackers (upper floor) Shops/Bar (ground floor)

Occupied by:	Porkies Takeaway Sounds Spex Eyewear Jean Jones Singapore Restaurant Camera House Blooms The Cri Bar The Cri Backpackers
Historic Places Trust classification:	1
Plans in existence:	<u>Building File 'X28'</u> 1932 - 7 sheets original drawings (p&w) 1964 - 15 sheets 1974 - plan 1976 - plan 1984 - 7 sheets 1987 - plans for hotel development
	Natusch Partnership File D/S C9 1932 - plans
Photo references:	<u>Art Deco Napier – 5<sup>th</sup> Edition</u> pg 37 -South facade
	<u>A Place in the Sun - Napier Rebuilt (HB Berry Memorial)</u> 2 photos of Hastings Street in the 1930's
	<u>Herald Tribune</u> 15/9/86 - interior of Harlows
	<u>Daily Telegraph</u> 19/11/86 - 1932 - photo of Hastings Street 29/11/90 - photo showing damage to 2nd floor
	Art Deco Trust

Criterion corner - 1980's

#### 26 Criterion Hotel

Written references:	<u>Daily Telegraph</u> 19/10/31 - impossible to raise funds for new building on behalf of the Napier City Council - proposal to lease site
	23/12/31 - tenders called for the lease of the site
	28/4/32 - 'ingenious financial arrangement' announced
	23/7/32 - tenders called for building
	16/8/32 - start to be made on hotel - plans to work two shifts blocked by unions
	5/11/90 - report on devastating fire the previous day
	other references- 30/9/32, 12/10/32, 2/12/32, 15/12/32, 19/12/32, 1/2/33, 24/3/33, 30/3/33, 5/4/33 and 31/5/33
Historical notes:	1932 - 20 000 pounds insurance loan negotiated for new hotel, site to be leased by a syndicate of local businessmen
	1988 - September, fire causes \$700 000 damage
	Restored, architects - Natusch Partnership Leadlight, Norfolk Pine window designed by Les Norwell, draughtsman in EA Williams office
District Plan:	Heritage Item Number 42 (under 48 Emerson Street address) in Appendix 13

### 26 Criterion Hotel



### 27 Market Reserve Building

Name of Building:	Market Reserve Building
Street Address:	28, 30, 34 Tennyson Street
Legal Description:	Lot 1 DP 20497
Architect:	Natusch & Sons under Associated Architects name
Builder:	Fletcher Construction
Date of completion:	1932
Style:	Two storied American Renaissance
Construction:	2 storeys, reinforced concrete Ground floor - 15' stud, plaster finish First floor - 12' & 10' stud, plaster board and plaster finish
Cost:	£26 777 (contract)
Building permits:	<ul> <li>1962 - renovations, £2439 &amp; specifications</li> <li>1963 - renovations to ground floor, £551</li> <li>1964 - small mezzanine, £250 &amp; plan</li> <li>1965 - alterations, £1800</li> <li>1967 - mezzanine in shop, £400 &amp; plan</li> <li>1969 - alterations, \$950 &amp; plans</li> <li>1976 - renovate entry, stair and first floor, construct new stair entry</li> <li>\$154 000 &amp; specifications</li> <li>1977 - alterations, specifications only</li> <li>See www.napierplanning.govt.nz (click 'property info' link)</li> </ul>
Original owner & Function:	Napier City Council Shops & offices
Current owner & Function:	F Malcolm, Prestige Consulting Group, J & S Collier Shops & offices
Occupied by:	Ujazi Cafe Craftworld Soul II Sole Upmarket Hair Statements Gallery The Beach Hut Subway Tattoo Tactics Alakebabs
Historic Places Trust classification:	1
Plans in existence:	Building File 'X412' 1926 - original preliminary plans on draughting film 2 sheets - original 3 storeys

### 27 Market Reserve Building

Photo references:	<ul> <li>1931 - 18 sheets for building</li> <li>1937 - 2 sheets alterations by Natusch</li> <li>1963 - 3 sheets</li> <li>1965 - alterations 8 sheets</li> <li>1977 - 19 sheets offices for NZ Government</li> <li>1978 - 1 sheet alterations for City Council</li> <li><u>Natusch Partnership File D/S M5</u></li> <li>1931 - plans</li> <li><u>D/S G2</u></li> <li>1976 - plans</li> <li><u>Daily Telegraph</u></li> <li>21/1/33 - shop front &amp; interior</li> <li><u>Art Deco Napier – 5<sup>th</sup> edition</u></li> <li>pg 30- exterior</li> </ul>
	<u>Berry Library HB Museum</u> 1932 - newly completed building with Masonic Hotel still under construction <u>Daily Telegraph</u> 2/2/32 - steel frame being erected 15/2/32 - photo of hollow plaster blocks being laid in floor 15/5/90 - photo of top storey facade (colour)
	<u>The HB Earthquake –2<sup>nd</sup> Edition</u> Pg 40
Written references:	<u>Daily Telegraph</u> 8/8/31 - contract let for building 14/9/31 - construction starts other references – 6/7/31, 15/2/32, 9/4/32, 6/7/37, and 7/12/32
Historical notes:	Building was planned in 1930/31. First new building begun after the quake.
	7/7/31 - tenders called, closing date set at 27/7/31
	Eastern half of upper floor occupied by Napier Public Library for many years
	Riveted steel frames used to make construction as noisy as possible
	Designed for one or more extra floors
District Plan:	Heritage Item Number 157 in Appendix 13

# 27 Market Reserve Building



# 28 Bryant's Building

Name of Building:	Bryant's Building
Street Address:	53-61 Hastings Street & 27 - 35 Tennyson Street
Legal Description:	Lots 1 & 2 DP 6127
Architect:	Finch & Westerholm (Napier)
Builder:	A Bryan
Date of completion:	1933
Style:	
Construction:	2 storeys, reinforced concrete
Cost:	£7769 (contract)
Building permits:	1933 - building, specifications only 1978 - alter corner entrance, \$1108 See <u>www.napierplanning.govt.nz</u> (click 'property info' link)
Original owner & Function:	JC Bryant Shops & offices
Current owner & Function:	High Schools Charitable Trust Board Shops & offices
Occupied by:	Salsa The Grumpy Mole Prometheus Foundation Degas
Historic Places Trust classification:	
Plans in existence:	<u>Building File 'X40'</u> 1932 - 8 sheets
	<u>Natusch Partnership File D/S Finch</u> 1932 - plans
Photo references:	Berry Library HB Museum 1935 - exterior
	The Art Deco Architecture of Napier pg 19 - Leadlight ceiling dome in the Grumpy Mole
	<u>Herald Tribune</u> 16/11/89 - colour photo of dome

<u>Art Deco Trust</u> 1989 - exterior (colour)

Written references: Daily Telegraph 10/9/32 - tenders called for building 15/10/32 - contract let 29/9/32, 15/10/32, 24/3/33 and 30/3/33

Historical notes: Originally a restaurant called The Trocadero occupied an internal space accessed from Tennyson Street. This later expanded into a Hastings Street shop and became The Napier Cafeteria.

August 1990 - Treats (later Blackmarket Cafe) commended by Art Deco Trust

1994 - Floodlighting installed. Art Deco Trust subsidised floodlighting. Napier cafe remodelled as "Black Market Cafe, in 1992 and original dado panel covered over Tennyson Street entrance blocked off in 1994.

1997 - Re-named and modelled as 'The Grumpy Mole' Bar

District Plan:

Heritage Item Number 95 in Appendix 13



#### 29 Ritchie's


Name of Building:	Ritchie's
Street Address:	41 & 45 Hastings Street
Legal Description:	Lots 3 & 6 DP 6127
Architect:	Finch & Westerholm (Napier)
Date of completion:	1932
Style:	Spanish Renaissance
Construction:	2 storeys, reinforced concrete & brick hipped roof, timber & iron Ground floor - 11'3" stud, plaster finish First floor - 9'6" stud, plaster & pinex
Cost:	£5792 (contract)
Building permits:	<ul> <li>1932 - specifications only for building</li> <li>1938 - alterations &amp; additions, 785 pounds with specifications</li> <li>1945 - additions, 560 pounds with specifications</li> <li>1962 - alterations &amp; additions, 350 pounds</li> <li>1968 - alterations &amp; additions, \$5622</li> <li>See www.napierplanning.govt.nz (click 'property info' link)</li> </ul>
Original owner & Function:	JW Ritchie Estate & HB Secondary Schools Education Board Business premises & shops
Current owner & Function:	High Schools Charitable Trust Board Shops, offices, bar/nightclub
Occupied by:	Chantal Emporium/The Yoga Room Phoenix nightclub
Plans in existence:	Building File 'X281' 1932 - 3 sheets 1938 - 3 sheets 1945 - 2 sheets 1968 - 8 sheets & other plans <u>Natusch partnership File D/S Finch</u> 1932 - plans
Photo references:	Berry Library HB Museum 1933 - view of Hastings Street Showing building Daily Telegraph 12/5/90 - upper facade (colour) Art Deco Trust 1989 - exterior (colour)

### 29 Ritchie's

Written references:	Daily Telegraph 3/11/32 - contract let other references – 6/7/32, 15/8/32, 11/10/32 and 1/12/32
Historical notes:	1932 - 2100 pound loan negotiated for reinstatement 1969 - (approx) sold to Christie
	The Daily Telegraph of 1 December 1932 reported that "A striking feature of the new buildingis the decoration at the top of the frontage by means of polished brass circular panels".
	Original clay tiles replaced by corrugated fibrolite then replaced in 1990 with Marseille tiles
District Disp.	Upritage Item Number 04 in Annondiv 12

#### District Plan:


Heritage Item Number 94 in Appendix 13



Name of Building:	Harston's
Street Address:	35 Hastings Street
Legal Description:	Lot 1 DP5069
Architect:	EA Williams (Napier)
Builder:	WM Angus
Date of completion:	1932 - reinstatement structure caged, facade remodelled
Style:	Spanish Mission
Construction:	2 storey, reinforced concrete & brick hipped roof, timber & iron 1 skylight Ground floor - 14' stud, plaster finish First floor - 12' stud
Cost:	1932 - 2998 £(contract)
Building permits:	1929 - new building, £5150 1932 - reconditioning, £2998 See <u>www.napierplanning.govt.nz</u> (click 'property info' link)
Original owner & Function:	Harstons Ltd Music shop & warehouse
Current owner & Function:	Alert Electrical Services Bar
Occupied by:	O'Flaherty's (ground floor) Havana Bar (upper floor)
Historic Places Trust classification:	1
Plans in existence:	<u>Building File 'X108'</u> 1926-29 - 2 sheets original drawings (I&w) 1932 - 3 sheets original drawings (p&w)
	Natusch Partnership File D/S H2 - 1932 plans

Photo references:	<u>Daily Telegraph</u> 21/1/33 - exterior 29/9/89 - facade (colour)
	<u>Art Deco Napier – 5<sup>th</sup> edition</u> pg 38-39 -1987 - upper facade and shop entrance
	Berry Library HB Museum 1933 - Hastings Street showing Harstons
	The Art Deco Architecture of Napier pg 30 - shopfronts of Harstons and Alsops (O'Flaherty's)
	Dominion 28/11/86 - full facade
	<u>Art Deco Trust</u> 1989 - exterior (colour)
Written references:	Daily Telegraph 14/4/31 - plans prepared, tenders being called, colour scheme, dark brown, red & green 31/11/32 - building completed, description 12/10/32 and 18/10/32
Historical notes:	Harstons erected new building 12 months before earthquake
	11/86 - sold at auction to J Stevens after death of Mr Neville Harston for \$126 500
	1990 - received Merit Award from Art Deco Trust for 'preserving a Napier tradition'
	1994 - sold after 10 years of neglect, the interior was altered by demolishing the separating wall between Harstons & Alsops.
	Facade repaired and repainted
	Floodlights installed
District Plan:	Heritage Item Number 89 in Appendix 13

# 30 Harston's



# 31 Ringland's

Name of Building:	Ringland's
Street Address:	29 Hastings Street
Legal Description:	Pt Tn Sec 135
Architect:	Finch & Westerholm (Napier)
Builder:	A Boyer
Date of completion:	1932
Style:	
Construction:	2 storeys, reinforced concrete, nickel-plated joinery Ground floor - 14' stud plaster finish First floor - 9' stud plaster finish
Cost:	£1830 (contract)
Building permits:	1932 - shop & office, £1830 1985 - additions to shop, \$5000 1989 - pierce internal wall, \$2500 with specifications See <u>www.napierplanning.govt.nz</u> (click 'property info' link)
Original owner & Function:	Ringland Bros. Business premises & shops
Current owner & Function:	Marra Family Trust Bar/Nightclub
Occupied by:	Neils Place Tattoo Studio
Historic Places Trust classification:	2
Plans in existence:	Building File 'X285' 1932 - 4 sheets
Photo references:	<u>Daily Telegraph</u> 21/1/33 - Exterior facade 25/9/89 - Chantall's shop front (colour)
	Berry Library HB Museum view down Hastings Street

# 31 Ringland's


Written references:	Daily Telegraph 1/8/32 - tenders called for building 3/9/32 - contract let other references – 10/11/31, 8/7/32, 3/9/32 and 15/12/32
Historical notes:	Dividing wall removed
District Plan:	Heritage Item Number 87 in Appendix 13



# 32 Barry Bros. Building

Name of Building:	Barry Bros. Building
Street Address:	21 Hastings Street
Legal Description:	Lot 1 DP 233
Architect:	Finch & Westerholm (Napier)
Builder:	AB Davis & Son
Date of completion:	1936
Style:	
Construction:	2 storeys, reinforced concrete Ground floor - 13'6" stud, plaster finish First floor - 11' stud unplastered walls
Cost:	£2400 (contract)
Building permits:	1936 - reconditioning, £2400 See <u>www.napierplanning.govt.nz</u> (click 'property info' link)
Original owner & Function:	Barry Bros Ltd Business premises
Current owner & Function:	S & C Carey Bar Apartments (first floor)
Occupied by:	The Brazen Head
Historic Places Trust classification:	
Plans in existence:	
Photo references:	
Written references:	<u>Daily Telegraph</u> 29/5/36, 19/8/36 & 24/8/36
Historical notes:	Interior remodelled in 2003 and exterior of north wall clad in plywood and veranda and shop front altered.
District Plan:	Heritage Item Number 85 in Appendix 13

# 32 Barry Bros. Building



### 33 Former Ministry of Works

Name of Building:	Former Ministry of Works
Street Address:	21-23 Browning Street
Legal Description:	Sec 2 SO 9738
Architect:	JT Mair (Government Architect Wellington)
Date of completion:	1938
Style:	Stripped Classical - Art Deco
Construction:	2 storeys, reinforced concrete
Cost:	
Building permits:	See <a href="https://www.napierplanning.govt.nz">www.napierplanning.govt.nz</a> (click 'property info' link)
Original owner & Function:	Government Building Offices
Current owner & Function:	PL Knowles & NJ Smith Offices
Occupied by:	
Historic Places Trust classification:	2
Photo references:	<u>Berry Library HB Museum</u> 1949 - corner facade 1939 - corner facade
	<u>Art Deco Napier – 5<sup>th</sup> edition</u> pg 45 - exterior
	The Art Deco Architecture of Napier pg 20, light outside
	Art Deco Trust lantern and entry
	<u>The New Napier – 2<sup>nd</sup> edition</u> Pg 44
Written references:	Daily Telegraph 29/8/31 - sketch plans for building drawn up other references – 29/8/31, 23/9/35, 22/4/36, 11/6/36, 19/5/37, 9/3/38, 3/9/38, 9/2/39 (visit Art Deco Trust for complete list)
	<u>Hawkes Bay Memorial Library</u> interesting 1930's lighthouse and geometric landscaping in front

# 33 Former Ministry of Works

Historical notes:	Building designed in 1936, opened in 1938 by Hon. R Semple, Minister of Works. Lighthouse and Landscape court probably designed in 1938.
	Previously know as the Ministry of Works building and the Ministry of Works and Development.
	The Interior is original and largely in tact.
	The building was clad in stone, which had badly eroded by 1990. The building was sold and repaired and painted.
District Plan:	Heritage Item Number 6 in Appendix 13

# 33 Former Ministry of Works





### 34 Telephone Exchange

Name of Building:	Telephone Exchange
Street Address:	35 Browning Street
Legal Description:	Pt Tn Sec 718
Architect:	JT Mair (Government Architect, Wellington)
Date of completion:	1937
Style:	Art Deco
Construction:	2 storeys, reinforced concrete & precast panels
Cost:	
Building permits:	1968 - heavily altered (facade retained) 1988 – alterations See <u>www.napierplanning.govt.nz</u> (click 'property info' link)
Original owner & Function:	Government Building Offices, telephone exchange & business premises
Current owner & Function:	Telecom Central Ltd Offices & carpark
Occupied by:	Owner
Historic Places Trust classification:	2
Plans in existence:	
Photo references:	Hawkes Bay Memorial Library library photo
	<u>Art Deco Trust</u> 1989 - exterior onto Browning Street (colour)
Written references:	<u>Daily Telegraph</u> 29/9/33, 24/4/36, 20/5/36, 22/5/36, 14/7/36, 20/7/36 (visit Art Deco Trust for complete list)
Historical notes:	Carpark situated where the Education Board Building stood previously
District Plan:	Heritage Item Number 7 in Appendix 13

# 34 Telephone Exchange



### 35 County Hotel

Name of Building:	County Hotel
Street Address:	12 Browning Street
Legal Description:	Lots 1-4, 7 & 10 DP 6356
Date of completion:	1908 - 10
Architect:	Original architect unknown – Finch & Pufflett did the 1935 addition
Style:	
Construction:	Reinforced concrete Basement - 7'6" stud, concrete floor Ground floor - 14' stud, concrete floor First floor - 11'6" stud, concrete floor Second floor - 10'6" stud wood floor
Cost:	£3000 (1931 reinstatement - contract)
Building permits:	1908-10 - original part ground floor and first floor in East corner 1936 - addition, 2 floors, west side, £400 with specifications 1946 - addition 2nd floor, £2438 with specifications 1952 - addition 2nd floor, £5000 1982 – re-roofed See <u>www.napierplanning.govt.nz</u> (click 'property info' link)
Original owner & Function:	Hawkes Bay County Council Offices
Current owner & Function:	The Barons Ltd Restaurant & Hotel
Occupied by:	County Hotel
Historic Places Trust classification:	2
Plans in existence:	<u>Building File 'X34'</u> 1935-36 - 6 sheets 1946 - 2 sheets 1952 - 2 sheets (upper floor added)
	Natusch Partnership File D/S Finch 1935 alteration plans
Written References:	<u>Daily Telegraph</u> 15/8/31, 23/5/36, 7/8/36 & 19/9/36
Photographic references:	<u>Art Deco Napier – 5<sup>th</sup> Edition</u> pg 56 – front elevation

<u>The Art Deco City – 3<sup>rd</sup> Edition</u> Pg 16 – front elevation

<u>The New Napier – 2<sup>nd</sup> Edition</u> Pg 6

Historical notes: Napier's first reinforced concrete building. Built originally as a spec building by the NZ Shipping Co and the HB County Council. Subsequently bought by the County Council. In the earthquake, the parapets fell off and were not replaced. After the Council moved to a new building in Hastings in the 1980s, ownership of the building reverted to the Napier City Council. John Stevens of Moneytree Investments bought and planned to develop the building but subsequently went bankrupt.

> After several years of being unoccupied or temporarily occupied, it was bought by Richard and Andrea Lysnar for conversion to a boutique hotel, the 'County Hotel' and the building was altered internally and new parapets were added.

District Plan: Heritage Item Number 5 in Appendix 13.



# 35 County Hotel




#### 36 HB Museum

HB Museum
5 & 9 Herschell Street & 3 Tennyson Street
Lot 1 DP 6369, Lots 1 & 3 DP 6307
JA Louis Hay (Napier) & L Williams, Natusch Partnership
Angus construction
Hybrid – Prairie style/ Egyptian revival (original section)
1936 (later sections added 1954, 1958, 1977)
2 storeys
<ul> <li>1974 - art gallery and basement, \$97 240</li> <li>1975 - art gallery and museum, \$357 917</li> <li>1980 - change patterns in basement, \$5000</li> <li>1985 - basement, stage 2</li> <li>1985 - renovate public display, \$150 000</li> <li>1985 - addition incorporated mezzanine audio room</li> <li>See www.napierplanning.govt.nz (click 'property info' link)</li> </ul>
Napier City Council & Hawkes Bay Art Society Museum & art gallery/ cinema
Napier City Council
HB Cultural Trust
Building File 'X624'1936 - 6 sheets1953 - 3 sheets for additions (Molden Gallery – international Style)1958 - 2 sheets for additions (Holt Gallery)1975 - alteration plans (Century Theatre – Modern Style)Natusch Partnership File D/S Hay1935-36 plansD/S H61953-58 alteration plans

#### 36 HB Museum

Photo references:	<u>Horizon magazine</u> 1987 - arch detail
	<u>Berry Library HB Museum</u> 1940 - Herschell Street facade, also numerous interior photos
	Art Deco Trust interior doors
	<u>The Art Deco City – 3<sup>rd</sup> Edition</u> Pg 31 –details of entrance and lamp
	<u>Art Deco Napier – 5<sup>th</sup> Edition</u> Pg 70-71 –details of entrance and doors
Written references:	Louis Hay Architect Pg 54-57
	<u>Daily Telegraph</u> 7/10/33, 26/9/34, 12/2/36, 29/1/37, 2/7/38 (visit Art Deco Trust for complete list)
Historical notes:	1977 - original entrance redesigned as loading dock
District Plan:	Heritage Item Number 112 in Appendix 13



Name of Building:	New Zealand Insurance
Street Address:	7 Tennyson Street
Legal Description:	Lot 1 DP 19183
Architect:	JA Louis Hay (Napier)
Builder:	N Cole
Date of completion:	1932
Style:	Art Deco
Construction:	Walls - reinforced concrete Roof - hipped CGI Ground floor - 11' and 11'6" stud, concrete floor First floor - 10' stud, concrete floor
Cost:	
Building permits:	<ul> <li>1932 - building with specifications</li> <li>1957 - additions to insurance company offices, £4900 pounds with specifications</li> <li>1970 - alterations, \$10 184 with specifications, alterations for dental surgery, \$13 650</li> <li>1972 - alteration to interior, \$10 184</li> <li>1980 - suspended ceilings, \$2912 with specifications</li> <li>1982 - demolish strong room, \$1000 with plan</li> <li>1985 - erect fire dividing wall, \$1400 with plan</li> <li>See www.napierplanning.govt.nz (click 'property info' link)</li> </ul>
Original owner & Function:	Kinross White Ltd Offices
Current owner & Function:	Lee Pee Limited, Christchurch Offices / Dental Surgery
Occupied by:	Dentists Money Managers Offices
Historic Places Trust classification:	2
Plans in existence:	<u>Building File 'X170'</u> 1930 - 4 sheets of plans 1957 - 6 sheets renovations 1969 - 2 sheets renovations to dental surgery 1970 - 5 sheets of office renovations 1980 - 2 sheets changing office plans

Photo references:	Daily Telegraph 21/1/33 - exterior facade shown in a photo of the Marine Parade
	<u>The Art Deco City – 3<sup>rd</sup> Edition</u> Pg 27 – detail of roof
	<u>Art Deco Trust</u> Photo of the building dated 1932
Written references:	Daily Telegraph 7/7/32 - tenders called for building 9/8/32 - contract let 22/12/32 - building completed other references – 19/4/32, 4/4/32, 13/5/32 and 29/10/32
Historical notes:	<ul> <li>1932 - finished in pure white</li> <li>1935 - Kinross White sold to NZI</li> <li>2 entrances have been closed at difference stages</li> <li>Named Hallesden House in 1999 by the owner but the name is not in general use.</li> </ul>
District Plan:	Heritage Item Number 156 in Appendix 13



Name of Building:	Former McGlashan's Building
Street Address:	39 Tennyson Street
Legal Description:	Lot 5 DP 6127
Architect:	Finch & Westerholm (Napier)
Builder:	AB Davis
Date of completion:	1932
Style:	Spanish Mission
Construction:	2 storeys, reinforced concrete concrete piers with brick panels roof, concrete & steel truss with CGI 4 skylights Ground floor - 13'4" stud, concrete floor First floor - 9' stud, concrete floor
Cost:	£2540 (contract)
Building permits:	1932 - auction mart, £2540 1948 - steel girder and ledged door, 50£ 1972 - printing factory and office, \$18 200 1986 - alterations to existing shop front, \$3000 See <u>www.napierplanning.govt.nz</u> (click 'property info' link)
Original owner & Function:	McGlashans Auction mart and offices
Current owner & Function:	High Schools Charitable Trust Board Offices
Occupied by:	Hawkes Bay Today
Plans in existence:	Building File 'X124' 1932 - 3 sheets
Photo references:	<u>Natusch Partnership File D/S D</u> 1932 - refer to Daily Telegraph originals <u>Berry Library HB Museum</u> 1932-33 interior of auction mart 1932 - new building opening
	<u>Art Deco Trust</u> 1989 - exterior (colour)

## 38 Former McGlashan's Building


	<u>The New Napier – 2<sup>nd</sup> Edition</u> Pg 37
Written references:	Daily Telegraph 12/5/32 - tenders called for building 15/6/32 - contract let 15/10/32 - building completed
Historical notes:	Originally dark buff finish with touches of maroon & green window frames
District Plan:	Heritage Item Number 161 in Appendix 13



Name of Building:	Former Macky, Logan & Caldwall
Street Address:	49 Tennyson Street
Legal Description:	Pt Lot 1 DP 503
Architect:	E Arthur Williams (Napier)
Builder:	Burlington Bros & McMillan
Date of completion:	1935
Style:	
Construction:	Walls - reinforced concrete Roof - gable wood truss 24G and CGI with 8 skylights Basement - 7'6" stud, concrete floor, plaster finish Ground floor - 12', 14', 10'6" studs, plaster walls
Cost:	£2800 (contract)
Building permits:	<ul> <li>1935 - office and warehouse, £2800 with specifications</li> <li>1960 - alterations, \$4562</li> <li>1961 - additions, \$6840</li> <li>1981 - alterations to reporters offices, \$42 666</li> <li>See <u>www.napierplanning.govt.nz</u> (click 'property info' link)</li> </ul>
Original owner & Function:	Macky Logan & Caldwall Business premises
Current owner & Function:	Makiri Lands Ltd Offices
Occupied by:	Vacant
Plans in existence:	<u>Building File 'X67/1'</u> 1935 - 1 sheet original drawings
	Natusch Partnership File D/S D refer Daily Telegraph originals
Photo references:	
Written references:	Daily Telegraph 22/7/34
Historical notes:	1960 - sold to Daily Telegraph 2003 a fire caused internal damage to the building 2004 the building was gutted during alterations and the façade altered
District Plan:	Heritage Item Number 162 in Appendix 13

## 39 Former Macky, Logan & Caldwall






Name of Building:	Daily Telegraph Building
Street Address:	49 Tennyson Street
Legal Description:	Pt Lot 1 DP 3371
Architect:	EA Williams (Napier)
Builder:	Fletcher Construction Co.
Date of completion:	1933
Style:	Art Deco
Construction:	Walls - reinforced concrete Roof - concrete over public office, skylights Ground floor - 12'6" stud, concrete floor, panelled and plaster finish, steel sashes First floor - 11' stud, concrete floor, plaster and panel finish
Cost:	£10 276 (contract)
Building permits:	<ul> <li>1931 - temporary premises, £1500</li> <li>1932 - business premises, £10,276 with specifications</li> <li>1948 - addition of runners room, £200 with specifications</li> <li>1957, 1960,1961 - specifications for alterations, readers room</li> <li>1961 - permit for above, £3450</li> <li>1971 - alterations addition of mezzanine, \$16,370 with specifications</li> <li>1972 - alterations, \$18 200 with specifications</li> <li>1973 - alterations for new press, \$34,098 with specifications</li> <li>1974 - reinstate fire damage over roof, \$2400</li> <li>1977 - addition of dangerous goods store, \$978</li> <li>1980 - alterations to reporters office, \$42,660 with specifications</li> <li>1983 - alterations to shop front, \$3000</li> <li>See www.napierplanning.govt.nz (click 'property info' link)</li> </ul>
Original owner & Function:	The Daily Telegraph Printing factory and office
Current owner & Function	Makiri Lands Ltd Real Estate Office
Occupied by:	Bayleys
Historic Places Trust classification:	1

Plans in existence: Photo references:	Building File 'X67/1'         1932 - 6 sheets original drawings (P&W)         1948 - plan         1957-61 - 7 sheets         1971 - 4 sheets         1972 - 6 sheets         1973 - 10 sheets         1983 - plans         Natusch Partnership File D/S D1         1932-63 original plans         1971 - plans         1974 - plans         1972-74 - plans for alterations         Art Deco Napier - 5 <sup>th</sup> edition         pg 34-35         exterior, interior column detail (colour)         Daily Telegraph         29/9/89 - facade (colour)         19/2/90 - 1931 photo
	4/12/90 - exterior paintwork completed <u>The Art Deco Architecture of Napier</u> pg 60 - front facade pg 61 - entrance Tennyson Street pg 62 - interior in early 30's - photo Mr C Geddis pg 63 - interior in early 30's - photo Mr C Geddis <u>The Art Deco City – 3<sup>rd</sup> Edition</u>
	Pg 8 – front elevation and interior detail
Written references:	<u>Daily Telegraph</u> 19/10/32 - tenders called for building 3/11/32 - contract let 2/12/32, 6/5/33 and 8/5/33
Historical notes:	1970's – new floor added into main office 1988 - floodlights inserted into main central office (designed by Natusch Partnership) Original lamps reputed to be in home of W Watson of Poraiti 1988 - exterior refurbished and painted in original colours colours and neon lighting was added 2002 – 1970's floor removed and interior restored, colour scheme altered
District Plan:	Heritage Item Number 160 in Appendix 13

# 40 Daily Telegraph Building



#### 41 Munster Chambers

Name of Building:	Munster Chambers
Street Address:	59 Tennyson Street
Legal Description:	Pt TS 126
Architect:	JA Louis Hay & Natusch & Sons (Napier)
Builder:	Curtlett Construction Co
Date of completion:	1933
Style:	Art Deco
Construction:	Single storey, reinforced concrete front, brick rear reinforced concrete piers & brick panel sides hipped roof with 6 skylights floors - front - concrete, rear - timber 11' stud, wood panel & plaster finish
Cost:	£1350 (contract)
Building permits:	<ul> <li>1931 - temporary reinstatement of premises, £148 with specifications and plans.</li> <li>1933 - new building, £1350 with specifications</li> <li>1973 - alterations, \$7000</li> <li>1979 - alterations, roofing additions, \$6000</li> <li>See <u>www.napierplanning.govt.nz</u> (click 'property info' link)</li> </ul>
Original owner & Function:	Dr ML Gleeson Business premises
Current owner & Function:	Sainsbury Trust Business premises
Occupied by:	Sainsbury, Logan & Williams/ S A Greer
Historic Places Trust classification:	2
Plans in existence:	<u>Building File 'X228'</u> 1933 - 6 sheets 1973 - plan 1979 - 2 sheets <u>Natusch Partnership File D/S G2</u> 1932 - plans for office
Photo references:	<u>Art Deco Napier – 5<sup>th</sup> edition</u> pg 63 – front elevation

#### 41 Munster Chambers

<u>The Art Deco Architecture of Napier</u> pg 13 - front facade

<u>Art Deco Trust</u> 1989 - exterior (colour)

<u>The New Napier – 2<sup>nd</sup> Edition</u> Pg 18


Written references:

Daily Telegraph 6/12/32 - construction to commence soon

Historical notes:

District Plan:

Heritage Item Number 166 in Appendix 13



Name of Building:	Sainsbury Logan & Williams
Street Address:	61 Tennyson Street
Legal Description:	Pt Tn Sec 126
Architect:	Finch & Westerholm
Builder:	Burlington Bros. & McMillan
Date of completion:	1932
Style:	Italian Renaissance
Construction:	2 storeys, reinforced concrete flat roof, concrete, 3 skylights Ground floor - 12' stud First floor - 10'6" concrete, 3 skylights
Cost:	£3375 (contract)
Building permits:	<ul> <li>1931 - temporary premises</li> <li>1932 - reconstruction, £3375 with specifications</li> <li>1947 - erect partitions, £75</li> <li>1981 - alterations, opening inwall to Munster Chambers,</li> <li>\$9600, internal alterations, \$10 000</li> <li>1982 - office alterations, \$10 000</li> <li>1984 - office alterations, \$9600</li> <li>See www.napierplanning.govt.nz (click 'property info' link)</li> </ul>
Original owner & Function:	Sainsbury Logan & Williams Solicitors chambers
Current owner & Function:	AM Morrison & S A Greer offices
Occupied by:	Sainsbury Logan & Williams
Historic Places Trust classification:	2
Plans in existence:	<u>Building File 'X228'</u> 1932 - 4 sheets 1947 - plans 1981 - plans <u>Natusch Partnership File D/S Finch</u> 1932 - plans
	Natusch Partnership File D/S S1 1969 - plans for office alterations

## 42 Sainsbury Logan & Williams

	Natusch Partnership File D/S mis 1969 plans for roof repairs
Photo references:	Asian Architect and Contractor May 1989 - Vol XIX #5, photo of corner
	<u>Art Deco Napier – 5<sup>th</sup> Edition</u> pg 54-55 exterior and detail of glass dome
	<u>Berry Library HB Museum</u> 1932 - Tennyson Street showing corner of building
	<u>The City Beautiful – 1933</u> Pg 34
Written references:	Daily Telegraph 16/4/32 - tenders called for building other references – 3/3/32, 19/4/32, 3/5/32 and 6/10/32
Historical notes:	Mission tiles removed from parapet
District Plan:	Heritage Item Number 167 in Appendix 13




Name of Building:	Ross & Glendinning Building
Street Address:	65 Tennyson Street
Legal Description:	Lot 5 DP 6117
Architect:	EA Williams (Napier)
Builder:	Fox & Hillen
Date of completion:	1932
Style:	
Construction:	Single storey reinforced concrete
Cost:	£3420 (contract)
Building permits:	1960 - specifications only for conversion to Social Security Department See <u>www.napierplanning.govt.nz</u> (click 'property info' link)
Original owner & Function:	Ross & Glendinning Warehouse & offices
Current owner & Function:	Antique Holdings Ltd Shop/business premises
Occupied by:	Napier Antique Centre Clive Ralph Photographer
Historic Places Trust classification:	2
Plans in existence:	<u>Building File 'X289'</u> 1932 - 2 sheets original drawings 1960 - 14 sheets
Photo references:	<u>Art Deco Napier – 5<sup>th</sup> Edition</u> pg 40 - exterior & detail
	Berry Library HB Museum 1932 - exterior, also photo of lobby and internal space
	The Art Deco Architecture of Napier pg 12 -Tennyson Street decorative detail from facade
	<u>Art Deco Trust</u> 1989 - exterior from corner (colour)

Written references:	Daily Telegraph 17/10/32 - tenders called for building 18/10/32 29/10/32 - contract let
	<u>NZ Historic Places</u> pg 7 - December 1990 - comment of use of Maori rafter panel decoration on exterior
	<u>The New Napier – 2<sup>nd</sup> Edition</u> Pg 17
District Plan:	Heritage Item Number 168 in Appendix 13

## 43 Ross & Glendinning Building





#### 44 Scinde Building

Name of Building:	Scinde Building
Street Address:	71 Tennyson Street
Legal Description:	Lot 1 DP 6134
Architect:	1932 - EA Williams with HA Westerholm (Napier) 1933 - Finch & Westerholm (Napier)
Builder:	Bull Bros.
Date of completion:	1932
Style:	Art Deco
Construction:	Single storey, reinforced concrete
Cost:	£3435 (contract)
Building permits:	1932 - office building, specifications only 1933 - specifications for lodge addition 1976 - alterations See <u>www.napierplanning.govt.nz</u> (click 'property info' link)
Original owner & Function:	Scinde Lodge Temple & offices
Current owner & Function:	Crombie & Ryan Offices
	Onices
Occupied by:	Network Wine Agency Leo Lafferty Barrister & Solicitor Auction Rooms Environmental Management Services
Occupied by: Historic Places Trust classification:	Network Wine Agency Leo Lafferty Barrister & Solicitor Auction Rooms
Historic Places Trust	Network Wine Agency Leo Lafferty Barrister & Solicitor Auction Rooms Environmental Management Services
Historic Places Trust classification:	Network Wine Agency Leo Lafferty Barrister & Solicitor Auction Rooms Environmental Management Services 2 <u>Building File 'X221'</u> 1932 - 4 sheets including 2 originals (P&W) 1933 - 3 sheets for 'Scinde Lodge Temple' by EA Williams & Finch &
Historic Places Trust classification:	Network Wine Agency Leo Lafferty Barrister & Solicitor Auction Rooms Environmental Management Services 2 <u>Building File 'X221'</u> 1932 - 4 sheets including 2 originals (P&W) 1933 - 3 sheets for 'Scinde Lodge Temple' by EA Williams & Finch & Westerholm <u>Natusch Partnership File D/S Finch</u> 1932 - plans for offices

Written references:	<u>Daily Telegraph</u> 10/11/32 - tenders called for offices 14/12/32 - contract let 25/2/33 - plans being prepared for completion of Scinde Lodge block - present one costing £3500, new one costing £2500-3500
Historical Notes:	Interior largely intact Rear building sold and refurbished in 2003 incorporating Scinde Lodge Halls and creating auction rooms linked with the neighbouring Antique centre
District Plan:	Heritage Item Number 169 in Appendix 13



## 45 Former Murray Roberts Building

Name of Building:	Former Murray Roberts Building
Street Address:	79 Tennyson Street
Legal Description:	Lot 1 DP 6117
Architect:	Finch & Westerholm (Napier)
Builder:	WJ Rood
Date of completion:	1932
Style:	Spanish Mission
Construction:	Single storey, reinforced concrete
Cost:	£3170 (contract)
Building Permits:	See <a href="https://www.napierplanning.govt.nz">www.napierplanning.govt.nz</a> (click 'property info' link)
Original owner & Function:	Waiapu Board of Diocesan Trustees Offices
Current owner & Function:	Nacom Intellectual Properties Ltd Retail
Occupied by:	Bay Beds Sarah Blewitt Dance
Plans in existence:	<u>Natusch Partnership File D/S Finch</u> 1932 - plans
	Natusch Partnership File D/S M10 1965 - office alterations
Photo references:	<u>Art Deco Trust</u> 1989 - exterior (colour)
Written references:	<u>Daily Telegraph</u> 19/2/32 - tenders called for the building 24/2/32 - contract let (22 tenders received) other references – 11/11/31, 5/1/32 & 19/4/32
Historical notes:	Built on the site previously occupied by Dr Gilray's private hospital by the Anglican Church for lease by Murray, Roberts & Co in 1932 Originally the building had a cream facade with inlaid tile designs
	1990 - received an Art Deco Grant for upgrading of the facade \$475 1995 - Facade altered (loading dock blocked in)
District Plan:	Heritage Item Number 172 in Appendix 13

# 45 Former Murray Roberts Building




## 46 Municipal Theatre

Name of Building:	Municipal Theatre
Street Address:	119 Tennyson Street
Legal Description:	Lot 2 DP 27955
Architect:	JT Watson (Napier)
Builder:	WM Angus Ltd
Date of completion:	1937
Style:	Art Deco
Construction:	3 storeys, reinforced concrete, timber floors Includes chrome, neon & fluorescent light fittings, ticket booth
Cost:	
Building permits:	1976 - additions to scenery dock, \$4000 + specifications See <u>www.napierplanning.govt.nz</u> (click 'property info' link)
Original owner & Function:	Napier City Council Theatre
Current owner & Function:	as above
Occupied by:	Municipal Theatre
Historic Places Trust classification:	1
Plans in existence:	<u>Building File 'X410'</u> 1937 - 15 sheets including 1 original on linen with approximately 20 working drawings 1976 - 1 sheet
Photo references:	Berry Library HB Museum 1920's - old Municipal Theatre facade 1938 - new theatre facade 1920's - old municipal theatre facade and internal 1938 - new facade
	<u>Art Deco Napier- 5<sup>th</sup> Edition</u> pg 50-51 - exterior, entrance, ornament details

	Daily Telegraph 12/5/90 - photo of foyer with lights on (colour) 29/9/89 - facade (colour) other references – 13/5/38 & 3/6/38
	<u>The Art Deco Architecture of Napier</u> pg 70 - front facade pg 71 - light fittings in foyer, walnut veneered ticket box pg 72 - light fittings on side wall of the theatre, detail of decorative panels on the exit doors pg 73 - auditorium ceiling
	<u>Art Deco Trust</u> 1985 - entrance
	<u>The Art Deco City – 3<sup>rd</sup> Edition</u> Pg 9 – internal details and front elevation
Written references:	Daily Telegraph 28/11/32 - sketch plan for new theatre being prepared 6/1/32 - only partial demolition was required as the foundations and 3 walls were still sound after the quake (visit Art Deco Trust for full list of references)
	Louis Hay Architect Pg 53-54
Historical notes:	Originally built 1912, designed by William Pitt. Louis Hay won a competition to design a new theatre but design proved too expensive, £15000, JT Watson (borough architect) then designed it to seat 1150.
	1/6/88 - \$1 million upgrading planned
	13/9/90 - options for \$5 million upgrading being considered - theatre virtually unchanged since 1937
	1990 - upgrading work begun (stage 1)
	1994 - upgrading work begun (stage 2)
District Plan:	Heritage Item Number 177 in Appendix 13

## 46 Municipal Theatre





#### 47 Former Fire Chief's House

Name of Building:	Former Fire Chief's House (Part of Deco Centre)
Street Address:	155-157 Tennyson Street
Legal Description:	Lot 2 DDP 732, Pt TS 110, 112, 113
Architect:	JA Louis Hay (Napier)
Builder:	
Date of Completion:	
Style:	Prairie Style
Construction:	2 storeys
Cost:	£8370 (contract - station & flats)
Building Permits:	See <a href="https://www.napierplanning.govt.nz">www.napierplanning.govt.nz</a> (click 'property info' link)
Original owner & Function:	Napier Fire Board Flats for Superintendent & driver
Current owner & Function:	Desco Holdings Flats & offices
Occupied by:	Kip McGrath Education Centre 2 flats
Historic Places Trust classification:	2
Photo references:	<u>Art Deco Trust</u> 1989 - entranceway & part of exterior (colour)
	<u>Art Deco Napier – 5<sup>th</sup> Edition</u> pg 65 – part of front elevation
Written references:	Daily Telegraph tenders called for flats & fire station
District Plan:	Heritage Item Number 179 in Appendix 13

### 47 Former Fire Chief's House




Name of Building:	Deco Centre (Former Napier Central Fire Station)
Street Address:	163 Tennyson Street
Legal Description:	Pt TS 110
Architect:	JA Louis Hay (Napier)
Builder:	Trevor bros Ltd
Date of completion:	1926 reconditioned 1932
Style:	Prairie Style
Construction:	2 storeys, reinforced concrete Ground floor originally a garage, converted to offices 1969
Cost:	£8370 (contract - station & flats)
Building permits:	<ul> <li>1932 - erect new fire station, £8370 + specifications</li> <li>1968 - alterations including strengthening and some demolition in</li> <li>North East corner, \$8800</li> <li>1969 - oil tank supply and heater, \$1950 + plans</li> <li>1971 - alterations, \$1023</li> <li>1976 - erect carport as an extension of existing roof, \$750 + plan</li> <li>See www.napierplanning.govt.nz (click 'property info' link)</li> </ul>
Original owner & Function:	Napier Fire Board Fire Station
Current owner & Function:	Desco Holdings Ltd Offices
Occupied by:	Art Deco Trust & others
Historic Places Trust classification:	2
Plans in existence:	Building File 'X168' 1931 - 11 sheets for reconstruction of Central Fire Station including 6 original drawings (P&W) + 1 linen plan 1968 - 4 sheets plans 1969-70 - 8 sheets to convert Fire Station to offices (Natusch & Co)
Photo references:	<u>Berry Library HB Museum</u> (a) - Fire Station before quake (b) - Fire Station after reconditioning

	<u>Art Deco Napier – 5<sup>th</sup> Edition</u> pg 64 - exterior
	Daily Telegraph 19/6/90 - facade of building
	<u>The New Napier – 2<sup>nd</sup> Edition</u> Pg 44
	<u>The Art Deco City – 3<sup>rd</sup> Edition</u> Pg 24-25 –front elevation
Written references:	Daily Telegraph 7/7/31 - Napier Fire board applying for 12 600 pound loan for restoration of equipment and building 1/7/32 - plans for new fire station completed, building to be moved back 10' for street widening 23/9/32 - tenders called for fire station & flats 12/10/32, 13/12/32, 9/2/33, 10/3/33 and 3/6/33
Historical notes:	1926 - JA Hay specifications for original station
	The building did originally have a brick facade but was rebuilt after the quake with reinforced concrete to same design
	First reports after the quake said the building was worthless and would have to be demolished.
	HB Museum Scrap Book 4 1988 - Hawkes Bay Art Deco Trust award 1990 - supreme award from the Art Deco Trust 1992 - Art Deco Trust occupied space from November
District Plan:	Heritage Item Number 180 in Appendix 13


### 48 Deco Centre






Name of Building:	Canning & Loudoun
Street Address:	116 Tennyson Street
Legal Description:	Lot 3 DP 460
Architect:	EA Williams (Napier)
Builder:	AB Davis & Sons
Date of completion:	1936
Style:	Art Deco
Construction:	Single storey, reinforced concrete gable roof, timber and CGI
Cost:	£1355
Building permits:	1936 - garage, £1355 See <u>www.napierplanning.govt.nz</u> (click 'property info' link)
Original owner & Function:	Rogers Garage
Current owner & Function:	Nacom Intellectual Properties Private car park building
Occupied by:	Nacom Intellectual Properties
Plans in existence:	
Photo references:	<u>Art Deco Napier – 5<sup>th</sup> edition</u> pg 45 - exterior (colour)
	Daily Telegraph 21/1/33 - exterior facade
Written references:	
Historical notes:	1936 - Rogers sold to Canning, Loudoun & Derry, £500 The original name for this building was Salmon Motors
District Plan:	Heritage Item Number 176 in Appendix 13

## 49 Canning & Loudoun



Name of Building:	Former Fenwick Flats
Street Address:	112 Tennyson Street
Legal Description:	Lot 2 DP 6176
Architect:	
Builder:	HC Curlett Construction Co. Ltd
Date of completion:	1933
Style:	Californian Bungalow
Construction:	walls - 11" brick and reinforced concrete roof - hipped, concrete tile 9' stud, wood floor
Cost:	£14 000
Building permits:	1933 - erect 2 flats, £14000 1980 - conversion to restaurant, \$5500 See <u>www.napierplanning.govt.nz</u> (click 'property info' link)
Original owner & Function:	EE Fenwick Flats
Current owner & Function:	W & C Axford Restaurant
Occupied by:	Trattoria alla Toscana, Italian Restaurant
Plans in existence:	<u>Building File 'X261'</u> 1933 - 2 sheets plans 1980 - 3 sheets alterations
Photo references:	<u>Art Deco Trust</u> 1989 - exterior (facade)
Written references:	
Historical notes:	1961 - sold to L Lloyd, 6500 pounds 1992 - interior upgrading – internal walls removed but ceilings retained
District Plan:	Heritage Item Number 175 in Appendix 13

#### 50 Former Fenwick Flats



### 51 Public Trust Office

Name of Building:	Public Trust Office
Street Address:	100 Tennyson Street
Legal Description:	Pt TS 163
Architect:	1921 - Hyland & Phillips 1931 - Stanley W Fearn (Wellington)
Builder:	1931 - Fletcher Construction Co
Date of completion:	1921 - original building 1931 - repaired & strengthened
Style:	Classical revival
Construction:	2 storeys, reinforced concrete, roof flat concrete basement - 6'6" stud, concrete floor, plaster finish ground floor - 16'9" stud, concrete floor, plaster finish first floor - stud 11'6" concrete floor, plaster finish
Cost:	1931 - £4300 - approx
Building permits:	1921 - specifications only for building 1931 - restoration, £4300 with specifications 1975 - re-roof & strengthen parapet, \$16 126 with specifications 1985/86 - strengthening and upgrading, \$196 451 See <u>www.napierplanning.govt.nz</u> (click 'property info' link)
Original owner & Function:	Public Trust Offices
Current owner & Function:	C Crombie Gym/offices
Occupies:	One to One Fitness Centre Fern Ridge Ltd
Historic Places Trust classification:	1
Plans in existence:	Building File 'X192' 1921 - 2 sheets 1931 - 3 sheets 1975 - 2 sheets

### 51 Public Trust Office

Photo references:	<u>Daily Telegraph</u> 29/9/89 - photo of facade (colour)
	Berry Library HB Museum Numerous photographs
	<u>The Art Deco City – 3<sup>rd</sup> Edition</u> Pg 16 – front and side elevations
Written references:	Daily Telegraph 4/7/31 - tenders called for strengthening building 6/8/31 - contract let 16/12/31
	Berry Library HB Museum articles on 1985 renovations
Historical notes:	Earthquake opened a hole 10' high & 15' wide in west wall, raining bricks on adjacent garage During 1931 repair the corner pillar was completely rebuilt 1990 - received Merit Award from Art Deco Trust for preserving interior 1994 - exterior refurbished 1998 – Public Trust left the building

District Plan:

Heritage Item Number 174 in Appendix 13



#### 52 Hildebrandt's Building

Name of Building:	Hildebrandt's Building
Street Address:	18 & 20 Dalton Street & 90 Tennyson Street
Legal Description:	Pt Lot 1 DP 2324
Architect:	JA Louis Hay (Napier)
Builder:	AB Davis & Sons
Date of completion:	1933
Style:	Art Deco
Construction:	single storey, reinforced concrete roof - hipped wood frame and CGI, 3 skylights 12'6" stud
Cost:	£2400 (contract)
Building permits:	<ul> <li>1932 - business premises, £2400 with specifications</li> <li>1963 - alterations, £3500 with specifications</li> <li>1976 - shop front Dalton Street, \$2000</li> <li>1978 - new entrance and canopy with specifications, \$1600</li> <li>See www.napierplanning.govt.nz (click 'property info' link)</li> </ul>
Original owner & Function:	GWH Hildebrandt Business premises
Current owner & Function:	HB Insurance Ltd Restaurant/café/offices
Occupied by:	Sangam Indian restaurant Café Aroma
Historic Places Trust classification:	2
Plans in existence:	<u>Building File 'X97'</u> 1932 - 1 sheet original drawings + 6 other sheets 1976 - 1 sheet 1978 - plans
Photo references:	<u>Art Deco Trust</u> 1989 - exterior (colour)

## 52 Hildebrandt's Building

Written references:	<u>Daily Telegraph</u> 17/11/32 - tenders called for building 13/12/32 - contract let 18/5/33
Historical notes:	1969 - GWH Hildebrandt sold to EMS Reid & Co, \$32 000
	1986 - Sold for \$165 000
	1989 - Bought by Bill Reilly, Bill Ripley, Jim Callinicos and renamed HBI House – later sold and reverted to original name
District Plan:	Heritage Item Number 24 in Appendix 13



## 53 Former HB Building & Investment Society Building

Name of Building:	Former HB Building & Investment Society Building
Street Address:	86 Tennyson Street
Legal Description:	Pt TS 165
Architect:	Finch & Westerholm (Napier)
Builder:	Bull Bros.
Date of completion:	1932
Style:	Stripped Classical
Construction:	2 storeys, reinforced concrete, hipped roof, 2 skylights Ground floor - 11' stud, timber floor, plaster finish
Cost:	£2289
Building permits:	1931 - temporary office, 100£ 1932 - offices, £2289 with specifications 1978 - alterations, \$10 000 See <u>www.napierplanning.govt.nz</u> (click 'property info' link)
Original owner & Function:	HB Building & Investment Society Business premises
Current owner & Function:	Mitchell Family Trust Offices & shop
Occupied by:	Anne Tolley MP Office Kathy Jones Clinical Psychologist United Travel
Plans in existence:	<u>Building permits 'X112'</u> 1932-3 - 3 sheets original drawings on linen 1978 - plan
	<u>Natusch Partnership File D/S Finch</u> 1932 - plans
Written references:	Daily Telegraph 6/5/32 - start made on building other references – 12/3/32, 19/4/32, 29/9/32 and 11/10/32
Historical notes:	1932 - finish of buff & dark brown - interior of heart rimu panels & white plaster. 1994 - partial restoration of exterior with advice from Art Deco Trust.
District Plan:	Heritage Item Number 173 in Appendix 13

## 53 Former HB Building & Investment Society Building



## 54 Former McCulloch Butler & Spence Building

Name of Building:	Former McCulloch, Butler & Spence Building
Street Address:	76 Tennyson Street
Legal Description:	Lot 1 DP 5081
Architect:	DB Frame - original building 1929 EA Williams (Napier) - reconditioning
Builder:	Walker & McBeath
Date of completion:	1933 - reconditioned
Style:	Stripped Classical
Construction:	Single storey, reinforced concrete
Cost:	£950
Building permits:	1932 - recondition building, £950 1963 - alter and extend premises, £1999 with specifications 1963 - additions, £1999 See <u>www.napierplanning.govt.nz</u> (click 'property info' link)
Original owner & Function:	McCulloch, Butler & Spence Offices
0	•
Function: Current owner &	Offices St Beads Ltd
Function: Current owner & Function:	Offices St Beads Ltd Shop
Function: Current owner & Function: Occupied by:	Offices St Beads Ltd Shop St Beads 1929 - 1 sheet of drawings
Function: Current owner & Function: Occupied by: Plans in existence:	Offices St Beads Ltd Shop St Beads 1929 - 1 sheet of drawings 1931 - 2 sheets of plans HB Berry Photo Library # W44
Function: Current owner & Function: Occupied by: Plans in existence:	Offices St Beads Ltd Shop St Beads 1929 - 1 sheet of drawings 1931 - 2 sheets of plans HB Berry Photo Library # W44 1930's - Waima properties building Art Deco Trust
Function: Current owner & Function: Occupied by: Plans in existence: Photo references:	Offices St Beads Ltd Shop St Beads 1929 - 1 sheet of drawings 1931 - 2 sheets of plans <u>HB Berry Photo Library # W44</u> 1930's - Waima properties building <u>Art Deco Trust</u> 1989 - exterior (colour) <u>Daily Telegraph</u>

## 54 Former McCulloch Butler & Spence Building



Name of Building:	Halsbury Chambers
Street Address:	74 Tennyson Street
Legal Description:	Pt TS 166
Architect:	JA Louis Hay (Napier)
Builder:	TG Pedlow
Date of completion:	1932
Style:	Stripped Classical
Construction:	Single storey, reinforced concrete front, reinforced concrete piers & brick panels, hipped roof, timber & CGI, skylights, 11' stud, concrete floor
Cost:	£1460 (contract)
Building permits:	1932 - business premises, £1460 with specifications See <u>www.napierplanning.govt.nz</u> (click 'property info' link)
Original owner & Function:	J Golding building for Messrs Rainbow, Hobbes and Nesbitt Business premises
Current owner & Function:	A & L Wilburn Offices
Occupied by:	Bay Investigations & Security Group Ltd Napier Mail McLarens Toplis
Plans in existence:	<u>Building File 'X259'</u> 1932 - original drawings + 2 other sheets
	<u>Natusch Partnership File D/S Hay</u> 1932 - plans
Photo references:	
Photo references:	1932 - plans <u>Art Deco Napier – 5<sup>th</sup> edition</u>
Photo references: Written references:	1932 - plans <u>Art Deco Napier – 5<sup>th</sup> edition</u> pg 62 - exterior (colour) <u>Art Deco Trust</u>
	1932 - plans <u>Art Deco Napier – 5<sup>th</sup> edition</u> pg 62 - exterior (colour) <u>Art Deco Trust</u>
Written references:	1932 - plans <u>Art Deco Napier – 5<sup>th</sup> edition</u> pg 62 - exterior (colour) <u>Art Deco Trust</u> 1989 - exterior (colour)

# 55 Halsbury Chambers





#### 56 Devon House

Name of Building:	Devon House (Former State Fire Insurance Office)
Street Address:	58 Tennyson Street
Legal Description:	Lot 1 DP 4302
Architect:	Gummer, Ford, Hoadley, Budge (Auckland)
Builder:	WM Angus Ltd
Date of completion:	1934
Style:	Stripped Classical
Construction:	walls - reinforced concrete roof - flat concrete, large steel-framed skylights basement - 8'4" stud, concrete floor ground floor - 18' stud, concrete floor
Cost:	4914 pounds
Building permits:	1934 - offices, £4914 with specifications 1960 - addition to offices, £4227 1979 - internal alterations, \$15 000 with specifications 1983 - major internal alterations building, \$47 350 See <u>www.napierplanning.govt.nz</u> (click 'property info' link)
Original owner & Function:	State Fire Insurance Offices
Current owner & Function:	Nacom Intellectual Properties Ltd Offices
Occupied by:	
Plans in existence:	Building File 'X220' 1933 - 4 sheets of plans 1959 - 3 sheets of alterations 1967 - renovations 14 sheets Natusch Partnership File D/S S4
	plans of original building & alterations
Photo references:	<u>Art Deco Trust</u> 1989 - exterior (colour)
Written references:	Daily Telegraph 3/2/34 & 1/10/34
Historical notes:	Restored and remodelled internally in 1995 by Steve McGavock Architects
District Plan:	Heritage Item Number 165 in Appendix 13 131

### 56 Devon House



## 57 Tennyson Chambers

Name of Building:	Tennyson Chambers
Street Address:	54 Tennyson Street
Legal Description:	Lot 1 DP 6588
Architect:	JA Louis Hay & Natusch & Sons (Napier)
Builder:	HC Curtlett Construction Co
Date of completion:	1932
Style:	Art Deco/ Wright influenced
Construction:	single storey, reinforced concrete. gabbled roof, timber truss & iron heart rimu floors
Cost:	£1995 (contract)
Building permits:	1932 - building, £1995 1963 - office alterations, £850 See <u>www.napierplanning.govt.nz</u> (click 'property info' link)
Original owner & Function:	Dr ML Gleeson Office block
Current owner & Function:	Mark Wilson Robertshawe Offices
Occupied by:	Bisson Moss & Co
Historic Places Trust classification:	2
Plans in existence:	<u>Building File 'X257'</u> 1962 - 2 sheets of plans 1932 - 9 sheets of drawings
	<u>Natusch Partnership File D/S G2</u> 1932 - plans
	Natusch Partnership File G/S B5 1962-71 plans for alterations
Photo references:	<u>Art Deco Trust</u> 1989 - exterior (colour)
	<u>The Art Deco City – 3<sup>rd</sup> Edition</u> Pg 28 – front elevation

# 57 Tennyson Chambers

Written references:	Daily Telegraph 11/1/32 - tenders called for building 19/4/32
Historical notes:	1993 - facade restored (except for original lettering) 1994 - used on Art Deco Weekend poster
District Plan:	Heritage Item Number 164 in Appendix 13



#### 58 Gladstone Chambers

Name of Building:	Gladstone Chambers
Street Address:	50 Tennyson Street
Legal Description:	Pt TS 169
Architect:	Finch & Westerholm (Napier)
Builder:	
Date of completion:	1932
Style:	Art Deco
Construction:	single storey, reinforced concrete
Cost:	£1700 (contract)
Building Permits:	See <a href="https://www.napierplanning.govt.nz">www.napierplanning.govt.nz</a> (click 'property info' link)
Original owner & Function:	Mason & Dunn Office
Current owner & Function:	Clearwater Securities Hairdressers / clinic
Occupiers:	Guru Hair Sculptures
Historic Places Trust classification:	2
Plans in existence:	<u>Natusch Partnership File D/S Finch</u> 1932 - plans
Photo references:	<u>Art Deco Trust</u> 1989 - exterior (colour)
Written references:	<u>Daily Telegraph</u> 15/2/32 - tenders called for building
Historical notes:	
District Plan:	Heritage Item Number 163 in Appendix 13

### 58 Gladstone Chambers



## 59 Kaiapoi Building

Name of Building:	Kaiapoi Building
Street Address:	42 Tennyson Street
Legal Description:	Pt TS 170
Architect:	Finch & Westerholm (Napier)
Builder:	Suburban Land & Construction Co Ltd
Date of completion:	1932
Style:	Stripped Classical
Construction:	2 storeys, brick & reinforced concrete gable roof, steel wood truss & CGI, concrete floors basement - 7'6" stud, plaster finish ground floor - 11' stud, plaster & panel finish first floor - 9' stud, plaster finish
Cost:	£5260 (contract)
Building permits:	1932 - building, £5260 1964 - alterations to internal walls, £200 1968 - convert offices for State Insurance, £22 237 1990 - office alterations, \$15 000 + specifications See <u>www.napierplanning.govt.nz</u> (click 'property info' link)
Original owner & Function:	Kaiapoi Woollen Manufacturing Co Ltd Offices & warehouse
Current owner & Function:	Tennyson Street Building Ltd Offices
Occupied by:	Bisson Moss
Historic Places Trust classification:	2 (known as State Insurance Building)
Plans in existence:	Building File 'X220' 1932 - 6 sheets Finch & Westerholm 1967 - 20 sheets of Natusch & Sons alterations 1990 - office alterations Natusch Partnership File D/S Finch
	1933 - building plans <u>Natusch Partnership File D/S S4</u> 1960 - alterations plans
	1969 - alterations plans

# 59 Kaiapoi Building

Photo references:	<u>Carnival book – The City Beautiful</u> pg 34 1933 – exterior
	<u>The Art Deco City – 3<sup>rd</sup> edition</u> Pg 17 – front elevation
Written references:	Daily Telegraph 5/8/32 - plans completed, tenders called for building 3/9/32 - contract let 27/2/32
Historical notes:	1967 - sold to State Insurance for \$77 000
District Plan:	Heritage Item Number 159 in Appendix 13



### 60 Bowman's Building

Bowman's Building
36-40 Tennyson Street, 64-72 Emerson Street, 1-7 Market Street
Lots 4, 5, 8 & 9 DP 6107
JA Louis Hay (Napier)
Burlington Bros. & McMillan
1932
Prairie Style
2 storeys, reinforced concrete
£13 000
<ul> <li>1932 - building, £13 000 with specifications</li> <li>1962 - shopfront and pattern alterations, £500</li> <li>1963 - office alterations</li> <li>1973 - alter office patterns, \$700</li> <li>1982 - repairs to facade, \$495 with specifications</li> <li>See www.napierplanning.govt.nz (click 'property info' link)</li> </ul>
Sarah Bowman Estate Shops & offices
L & P Jackson Shops / offices/ café/restaurant
L J Hooker Real Estate House of Travel Eko Napier Monumental Service Pacific Gifts Smiths Sport Shoes Turkish Delight Nouveau Beauty Clinic The 19 Thirty's Café Graham Weaver & Associates
2
<u>Building File 'X623'</u> 1932 - 2 sets of 13, including 1 amended plan 1962 - proposed shopfront plan <u>Natusch Partnership File D/S Hay</u> 1932 - plans

## 60 Bowman's Building

Photo references:	Daily Telegraph 21/1/33 - jeweller's shop front in building
	<u>Berry Library HB Museum</u> 1933 - exterior collection of original colour scheme
	<u>The City Beautiful – 1933</u> Pg 10 & 64
Written references:	Daily Telegraph 23/8/32 - tenders called for building 25/6/32, 10/9/32, 12/10/32, 10/12/32, 15/12/32, 9/2/33, 18/2/33 and 21/4/33
Historical notes:	Plaque installed in street 1991
District Plan:	Heritage Item Number 158 in Appendix 13



#### 61 HB Chambers

Name of Building:	HB Chambers
Street Address:	78-82 Emerson Street
Legal Description:	Pt TS 170
Architect:	EA Williams (Napier)
Builder:	Holder Bros
Date of completion:	1932
Style:	Art Deco
Construction:	2 storeys, reinforced concrete, hipped roof of timber & iron Ground floor - 13' stud, plaster finish First floor - 11' stud
Cost:	£5400 (contract)
Building permits:	1932 - erect building, £5400 with specifications 1972 - alterations, \$1200 with specifications 1975 - shop alterations 1981 - alter partitions for restaurant, \$3500 See <u>www.napierplanning.govt.nz</u> (click 'property info' link)
Original owner & Function:	FW Triggs Shops & business premises
Current owner & Function:	HB Chambers Partnership Shops & restaurant
Occupied by:	Elaine's Beauty Therapy & Perfumery Charlie's Restaurant Jeffery's Menswear Palm Court Handbags & luggage
Historic Places Trust classification:	2
Plans in existence:	Building File 'X245' 1972 plans

Photo references:	<u>Art Deco Napier – 5<sup>th</sup> edition</u> pg 36 - facade (colour)
	<u>Daily Telegraph</u> 21/1/33 - shopfront
	<u>Art Deco Trust</u> 1989 - exterior (colour)
	<u>The Art Deco City – 3<sup>rd</sup> Edition</u> Pg 12 – upper floor detail
Written references:	Daily Telegraph 25/8/32 - tenders called for building 3/10/32 - contract let
Historical notes:	1985 – Dijon restaurant opened on the top floor 1990 - JuJu's restaurant received Art Deco Trust merit award for refurbished interior Later renamed "The 1932 Art Deco Restaurant" – then "Charlies"
	1994 - repainted

District Plan:



Name of Building:	Olympic Properties (1936)
Street Address:	112 Emerson Street
Legal Description:	Lot 2 DP 6324
Architect:	JA Louis Hay
Builder:	
Date of completion:	1936
Style:	Spanish Mission flavour
Construction:	2 storeys, reinforced concrete flat roof - concrete Ground floor - 13' stud, plaster finish, timber floor First floor - 10' stud, plaster finish
Building permits:	1935 - building specifications only 1960 - alterations See <u>www.napierplanning.govt.nz</u> (click 'property info' link)
Original owner & Function:	N Paxie Shop & flat
Current owner & Function:	Olympic Properties Ltd cafe
Occupied by:	National Café
Historic Places Trust classification:	2
Plans in existence:	<u>Building File</u> 1935 - 1 sheet 1960 - 2 sheets
Photo references:	<u>Art Deco Trust</u> 1989 - exterior (colour)
Written references:	Daily Telegraph 20/4/36 & Daily Telegraph carnival issue
Historical notes:	National café refurbished in 1960 by Natusch & Sons. Received Art Deco Award in 2003 for the preservation of its interior
District Plan:	Heritage Item Number 48 in Appendix 13

# 62 Olympic Properties (1936)



Name of Building:	Olympic Properties (1949)
Street Address:	116-118 Emerson Street
Legal Description:	Lot 1 DP 6324
Architect:	JT Watson (Napier)
Builder:	WL Atherfold
Date of completion:	1949
Style:	Plain
Construction:	2 storeys, reinforced concrete, flat & hipped roof landing on roof Ground floor - 13'6" stud, plaster finish First floor - 9'3" stud
Cost:	£5606 (contract)
Building permits:	1949 - building, £5606 1971 - shop front altered, \$490 See <u>www.napierplanning.govt.nz</u> (click 'property info' link)
Original owner & Function:	N Paxie Shop & office
Current owner & Function:	Olympic Properties Ltd Shop/Apartment
Occupied by:	Ladybird Gifts
Plans in existence:	1949 - plumbing & drainage, 1 sheet original drawings
Photo references:	
Written references:	
Historical notes:	Originally planned as 3 storeys in 1942 & built in 1949 as 2 storeys
District Plan:	Heritage Item Number 47 in Appendix 13

# 63 Olympic Properties (1949)



Name of Building:	Smith & Chambers Buildings
Street Address:	122-132 Emerson Street
Legal Description:	Pt Lot 5 DP 2324
Architect:	H Alfred Hill (Napier)
Builder:	Fletcher Construction Co
Date of completion:	1932
Style:	Art Deco
Construction:	2 storeys, reinforced concrete
Cost:	£5606 (contract)
Building permits:	1975 - construct mezzanine, \$750 1977 - alterations, \$7200 See <u>www.napierplanning.govt.nz</u> (click 'property info' link)
Original owner & Function:	Smith & Chambers Trust Shop premises and purpose built flats above
Current owner & Function:	Emerson Family Trust Shop & offices
Occupied by:	Just Looking Cox's Menswear Regal Shoes Annah S Zachery's
Plans in existence:	<u>Building File 'X219'</u> 1932 - 3 sheets 1975 - 2 sheets 1977 - plan
Photo references:	HB Museum Scrap Book 2 detailing of plasterwork on facade
	<u>Art Deco Trust</u> 1989 -exterior (colour)
	<u>The Art Deco City – 3<sup>rd</sup> Edition</u> Pg 11 – upper floor elevation
Historic Places Trust classification:	2

### 64 Smith & Chambers Building

Written references:

Daily Telegraph 11/4/32 - tenders called for building 5/10/32 - building completed

District Plan:

Heritage Item Number 50 in Appendix 13



Name of Building:	JS Golding
Street Address:	134 Emerson Street
Legal Description:	Pt Lot 4 DP 2324
Architect:	Finch & Westerholm (Napier)
Builder:	JJ Lee
Date of completion:	1933
Style:	Stripped Classical
Construction:	single storey, reinforced concrete, hipped roof of timber & CGI 2 shop fronts 12' stud, plaster finish, plaster ceiling
Cost:	£1500 (contract)
Building permits:	1932 - building for JS Golding, £1500 with specifications 1967 - alter shop, \$1800 1973 - install aluminium doors, \$400 1976 - remove concrete petitions, reinstate with concrete beam, replace shopfront, \$3400 1977 - renovate, \$1500 + plan 1978 - alter shop front, \$6,000 See <u>www.napierplanning.govt.nz</u> (click 'property info' link)
Original owner & Function:	JS Golding Chemist shop & offices
Current owner & Function:	SH Reaney & AA Smith Shops & offices
Occupied by:	Caroline Eve Electric City Music
Plans in existence:	Building File 'X173'1932 - 1 original linen drawing1967 - plans1976 - plans1978 - plans1989 - planNatusch Partnership File D/S Finch1932 - plansNatusch Partnership File D/S A11978 - alteration plans

Photo references:	<u>The New Napier – 2<sup>nd</sup> Edition</u> Pg 36 – Dockery's Grocery
Written references:	Daily Telegraph 9/9/32 - tenders called for building 13/12/32, 15/12/32, 7/1/33, 28/2/33 and 16/6/33
Historical notes:	1935 - sold for £2797 1982 - sold for \$135 000
District Plan:	Heritage Item Number 53 in Appendix 13



### 66 Self-Help Shoppers Fair Building

Name of Building:	Self-Help Shoppers Fair Building
Street Address:	144 Emerson Street
Legal Description:	Pt Lot 2 DP 4865
Architect:	JA Louis Hay
Builder:	Reid Bros
Date of completion:	1933
Style:	Art Deco
Construction:	Single storey, reinforced concrete, hipped roof of timber & iron, 1 skylight, mezzanine floor at rear
Cost:	£2477 (contract)
Building permits:	1932 - building, £2477 with specifications 1962 - alter shop & front, £2000 with specifications See <u>www.napierplanning.govt.nz</u> (click 'property info' link)
Original owner & Function:	Allens Furniture showroom
Current owner & Function:	G & H Townshend Shop & office
Occupied by:	No. 1 Shoe Warehouse
Historic Places Trust classification:	2
Plans in existence:	<u>Building File 'X619'</u> 1932 - 3 sheets 1962 - plan
	<u>Natusch Partnership File D/S Hay</u> 1932 - plans
Photo references:	<u>Art Deco Trust</u> 1989 - exterior (colour)
Written references:	Daily Telegraph 13/12/32 - contract let for building
Historical notes:	1994 - false ceiling installed below original metal ceiling
District Plan:	Heritage Item Number 55 in Appendix 13

# 66 Self-Help Shoppers Fair Building



### 67 Gallate's

Name of Building:	Gallate's
Street Address:	148 Emerson Street
Legal Description:	Lot 3 DP 6825
Architect:	JA Louis Hay (Napier)
Builder:	Holder Bros
Date of completion:	1932
Style:	Art Deco
Construction:	2 storey, brick & reinforced concrete hipped roof, timber & CGI wooden floors Ground floor - 13' stud First floor - 11' stud
Cost:	£4000 (contract)
Building permits:	1932 - building £4000 1972 - alterations, new ceiling, \$3954 1984 - alterations, \$12 600 See <u>www.napierplanning.govt.nz</u> (click 'property info' link)
Original owner & Function:	Woollen Distributors Ltd Office
Current owner & Function:	J B R Nominees Ltd Shop & flat
Occupied by:	Chris Wiig Menswear
Plans in existence:	
Photo references:	<u>Art Deco Trust</u> 1989 - exterior (colour)
Historical notes:	1986 - sold in November to P Young (\$113 000)
District Plan:	Heritage Item Number 56 in Appendix 13



### 68 Readings Building

Name of Building:	Readings Building
Street Address:	152 Emerson Street
Legal Description:	Lot 2 DP 6825
Style:	
Construction:	Single storey, reinforced concrete
Cost:	
Building Permits:	See <a href="https://www.napierplanning.govt.nz">www.napierplanning.govt.nz</a> (click 'property info' link)
Original Owner & Function	
Current Owner & Function	J D Sewell & K M Ross
Occupied by: Function:	T & T Childrenswear Shop
Plans in existence:	
Photo references:	<u>Art Deco Trust</u> 1989 - exterior (colour)
	Hawkes Bay Museum photos of Readings Shop
Written references:	<u>The New Napier – 2<sup>nd</sup> Edition</u> Pg 35
Historical notes:	
District Plan:	Heritage Item Number 58 in Appendix 13

# 68 Readings Building




Name of Building:	Briasco's Building
Street Address:	162 Emerson Street
Legal Description:	Lot 3 DP 2324
Architect:	EA Williams (Napier)
Builder:	WM Angus Ltd
Date of completion:	1930 - original building 1932 - reinstated
Style:	Stripped classical with maori motifs
Construction:	2 storeys, reinforced concrete Ground floor - 14'6" stud, terazzo marble & oak finish
Cost:	£4875 (contract)
Building permits:	1932 - recondition building, £4875 1975 - structural alterations, removed wall panels 1978 - reinstate fire damage, \$19 990 See <u>www.napierplanning.govt.nz</u> (click 'property info' link)
Original owner & Function:	Briasco's / Londontown Dry cleaning & cloth dying shop
Current owner & Function:	Napier Holdings Ltd Shops
Occupied by:	Paper Plus Body Shop Overland Shoes
Historic Places Trust classification:	2
Plans in existence:	<u>Building File 'X42'</u> 1932 - 4 sheets of plans, including 1 original drawing on linen 1967 - 2 sheets for renovations
	Natusch Partnership File D/S MC2 1967 - alteration plans
Photo references:	Daily Telegraph 21/1/33 - exterior facade
	<u>Art Deco Trust</u> 1989 - exterior (colour)

Written references:	Daily Telegraph 4/3/32 - tenders called for restoring building 17/8/32 and 1/12/32
Historical notes:	Survived earthquake largely intact but burnt out 1974 - sold to McCready, \$160 000 1991 - original verandah fascia was covered by signage 2003 – mezzanine floor demolished. Refurbished to recreate 3 shops with replicated lead light glazing to ground floor shops

District Plan:

Heritage Item Number 159 in Appendix 13




## 70 Kidsons Building

Name of Building:	Kidsons Building
Street Address:	170-172 Emerson Street (26-28 Dalton Street)
Legal Description:	Lot 1 DP 6088
Architect:	H Alfred Hill
Builder:	Holder Bros
Date of completion:	1933
Style:	Art Deco
Construction:	2 storeys, reinforced concrete with washroom on roof, flat roof, concrete
Cost:	£2219 (contract)
Building permits:	1933 - building, with specifications 1967 - alter Emerson shop fronts, \$5000 1975 - erect mezzanine, \$750 1978 - shop alterations, \$7200 See <u>www.napierplanning.govt.nz</u> (click 'property info' link)
Original owner & Function:	Smith & Chambers Trust Syndicate Business premises & flat
Current owner & Function:	Waterjump Bar & Grill Ltd Shop, flat and Dental lab
Occupied by:	HBK Napier Dental Lab Apartment
Historic Places Trust classification:	2
Plans in existence:	Building File 'X218' 1932 - 3 sheets
	<u>Building File 'X219'</u> 1932 - 4 sheets including 1 original drawing 1975 - 2 sheets 1978 - plans
Photo references:	<u>Art Deco Napier – 5<sup>th</sup> edition</u> pg 73- west facade (colour)
	<u>Asian Architect and Contractor</u> 1989 - photo of Kidsons building

### 70 Kidsons Building

	<u>Art Deco Trust</u> Frieze decoration on façade
	<u>The Art Deco City – 3<sup>rd</sup> Edition</u> Pg 11 –upper floor detail
	<u>The New Napier – 2<sup>nd</sup> Edition</u> Pg 5
Written references:	<u>Daily Telegraph</u> 30/3/32 - tenders called for building 5/10/32 - building completed
Historical notes:	Originally light buff with brown & other colours
	1995 - Kidsons closed down and re-opened in August as 'ESPRIT'
	2002 – The 2 shops were amalgamated and one entranceway removed.
District Plan:	Heritage Item Number 61 in Appendix 13

# 70 Kidsons Building



## 71 Napier Building

Name of Building:	Napier Building
Street Address:	174-180 Emerson Street
Legal Description:	Pt Lot 1 DP 4856
Architect:	Finch & Westerholm (Napier)
Builder:	JJ Lee
Date of completion:	1933
Style:	Stripped Classical
Construction:	2 storeys, reinforced concrete 4 shop fronts, concrete floors
Cost:	£5333 (contract)
Building permits:	1962 - alter shopfronts + plan, £180 1974 - alter shopfront + plan, £180 1976 - reroof existing upstairs, \$1240 1989 - dividing wall in shop, \$3000 See <u>www.napierplanning.govt.nz</u> (click 'property info' link)
Original owner & Function:	JS Golding Shops & offices
Current owner &	Charter Deate Ltd
Function:	Charter Boats Ltd Shops, café and hairdressers
Function:	Shops, café and hairdressers Max Chapmans Watch Repairs The Upstairs Gallery Divine Houston Dental Lab The Cool Connection Hairdressers De Lucas Café
Function: Occupied by: Historic Places Trust	Shops, café and hairdressers Max Chapmans Watch Repairs The Upstairs Gallery Divine Houston Dental Lab The Cool Connection Hairdressers De Lucas Café Art Zone

# 71 Napier Building


Written references:	Daily Telegraph 28/10/32 - tenders called for building 26/11/32 - contract let 23/9/32 and 3/6/33
Historical notes:	1981 - sold for \$277,650
District Plan:	Heritage Item Number 62 in Appendix 13



### 72 Burtons Building

Name of Building:	Burton's Building
Street Address:	182-186 Emerson Street
Legal Description:	Pt TS 162
Architect:	HJ Doherty
Builder:	BE Bartlett
Date of completion:	1933
Style:	Art Deco
Construction:	single storey, reinforced concrete, hipped roof, timber & iron 3 shop fronts 12' stud, plaster finish
Cost:	£1634 (contract)
Building permits:	1932 - building, £1634 1974 - new aluminium shop front, \$5475 1975 - build cool store, \$2200 See <u>www.napierplanning.govt.nz</u> (click 'property info' link)
Original owner & Function:	TH Boston Business premises
Current owner & Function:	Eric Burton Shops
Occupied by:	The Chocolate Connection Jacaranda Revamp
Plans in existence:	Building File 'X41' 1931 - 2 sheets 1974 - 4 sheets
Photo references:	Daily Telegraph 21/1/33 - exterior
	<u>Art Deco Trust</u> 1989 - facade
Written references:	Daily Telegraph 11/10/32
Historical notes:	Original name on building was 'Bostons Building', still there in 1982 when photographed by James White (see HB Museum Library).
District Plan:	Heritage Item Number 63 in Appendix 13

## 72 Burtons Building



## 73 CE Rogers

Name of Building:	CE Rogers
Street Address:	190 Emerson Street (through to 108 Tennyson Street)
Legal Description:	Pt TS 162
Architect:	Finch & Westerholm (Napier)
Builder:	1935 - H Faulknor Ltd (Emerson Street) 1940 - W Atherfold Builder (Tennyson Street)
Date of completion:	1932-40
Style:	Spanish Mission (Emerson Street frontage) Neo – Norman (Tennyson Street entrance)
Construction:	Built in 3 stages 2 & 3 storeys, reinforced concrete hipped & gable roof, timber & iron
Cost:	£1954 (contract)
Building Permits:	See <a href="https://www.napierplanning.govt.nz">www.napierplanning.govt.nz</a> (click 'property info' link)
Original owner & Function:	CE Rogers & Co Furniture factory & shop & Undertakers
Current owner & Function:	Hendrikus & Askes and SP Freeman Retail shop
Occupied by:	Dressways
Historic Places Trust classification:	2
Plans in existence:	<u>Natusch Partnership File D/S Finch</u> 1932 - plans
Photo references:	Daily Telegraph 21/1/33 - exterior
	<u>Art Deco Napier – 5<sup>th</sup> Edition</u> pg 53 - facade
Written references:	Daily Telegraph 12/3/32 - tenders called for building other references – 28/8/31, 2/3/32 & 17/3/32
District Plan:	Heritage Item Number 64 in Appendix 13

# 73 CE Rogers





### 74 Fenwick Building

Name of Building:	Fenwick Building
Street Address:	196-200 Emerson Street
Legal Description:	Lot 1 DP 6176
Architect:	EA Williams (Napier)
Builder:	HC Curtlett Construction Co
Date of completion:	1932
Style:	Art Deco
Construction:	2 storeys, reinforced concrete front, reinforced concrete piers & brick panels, hipped flat roof, concrete floors Ground floor - 12'6" stud plaster finish, First floor - 10' stud
Cost:	£2595 (contract)
Building permits:	1932 - build shops and flats, £2595 1965 - alter shopfront, £400 1967 - alter office workshop and storage, £200 1975 - alter shopfront, \$1200 See <u>www.napierplanning.govt.nz</u> (click 'property info' link)
Original owner & Function:	J Fenwick Shops & flat
•	
Function: Current owner &	Shops & flat Axford Family Trust
Function: Current owner & Function:	Shops & flat Axford Family Trust Shops Trendz Fashion Relationship Services HB
Function: Current owner & Function: Occupied by:	Shops & flat Axford Family Trust Shops Trendz Fashion Relationship Services HB The Gamesman Building File 'X266' 1932 - 1 sheet original drawings & specifications 1965 - 2 sheets drawings alter shopfront
Function: Current owner & Function: Occupied by: Plans in existence:	Shops & flat Axford Family Trust Shops Trendz Fashion Relationship Services HB The Gamesman Building File 'X266' 1932 - 1 sheet original drawings & specifications 1965 - 2 sheets drawings alter shopfront 1967 - 2 sheets of drawings & 1975 - 1 sheet drawings Art Deco Trust

# 74 Fenwick Building



## 75 King Building

Name of Building:	King Building
Street Address:	202 Emerson Street
Legal Description:	Lot 2 DP 1761
Architect:	AB Davis & Sons (Napier)
Builder:	AB Davis & Sons
Date of completion:	1932
Style:	
Construction:	2 storeys, reinforced concrete, hipped roof, concrete floors 1 shop front
Cost:	£1850 (contract)
Building permits:	<ul> <li>1932 - building, £1850 with specifications</li> <li>1970 - alterations and additions, \$1000</li> <li>1974 - renew shop front, \$1200</li> <li>1982 - building new offices to 1st floor, \$22 000</li> <li>See <u>www.napierplanning.govt.nz</u> (click 'property info' link)</li> </ul>
Original owner & Function:	Arch King Shops & offices
0	
Function: Current owner &	Shops & offices Methodist Church of NZ
Function: Current owner & Function:	Shops & offices Methodist Church of NZ Shops & offices Manchester Unity Regional
Function: Current owner & Function: Occupied by:	Shops & offices Methodist Church of NZ Shops & offices Manchester Unity Regional Credit Unions Public facility and offices <u>Building File – 'X277'</u> 1932 – 3 sheets plans 1932 – 1 sheet of additions (AB Davis) 1970 – plans 1974 – plans for proposed alterations 1982 - plans <u>Art Deco Trust</u>
Function: Current owner & Function: Occupied by: Plans in existence:	Shops & offices Methodist Church of NZ Shops & offices Manchester Unity Regional Credit Unions Public facility and offices <u>Building File – 'X277'</u> 1932 – 3 sheets plans 1932 – 1 sheet of additions (AB Davis) 1970 – plans 1974 – plans for proposed alterations 1982 - plans
Function: Current owner & Function: Occupied by: Plans in existence: Photo references:	Shops & offices Methodist Church of NZ Shops & offices Manchester Unity Regional Credit Unions Public facility and offices <u>Building File – 'X277'</u> 1932 – 3 sheets plans 1932 – 1 sheet of additions (AB Davis) 1970 – plans 1974 – plans for proposed alterations 1982 - plans <u>Art Deco Trust</u>

# 75 King Building



Name of Building:	Singer Building
Street Address:	208 Emerson Street
Legal Description:	Lot 1 DP 1761
Architect:	JA Louis Hay
Builder:	Holder Bros
Date of completion:	1932
Style:	Art Deco
Construction:	single storey, reinforced concrete, gable roof, timber & iron concrete floors, 1 shop front 12' stud, plaster finish, lowered pinex ceiling in shop
Cost:	£576 (contract)
Building permits:	1932 - building, £576 1934 - specifications 1971 - interior alterations, \$1748 with specifications 1971 - erect out building, \$630 with specifications 1971 - alter shop front, \$601 See <u>www.napierplanning.govt.nz</u> (click 'property info' link)
Original owner & Function:	Dr Gilray Shop
Current owner & Function:	Skilton J E & J I Partnership Shop
Occupied by:	Dutch Treat
Plans in existence:	<u>Building File 'X267'</u> 1932 - 3 sheets plans 1971 - 2 sheets plans
Photo references:	<u>Art Deco Trust</u> 1989 - exterior (colour)
Written references:	
Historical notes:	
District Plan:	Heritage Item Number 68 in Appendix 13

# 76 Singer Building



#### 77 Colenso House

Name of Building:	Colenso House
Street Address:	210-222 Emerson Street
Legal Description:	Lot 1 DP 25329
Architect:	E.A. Williams
Builder:	Holder Bros
Date of completion:	1932
Style:	Spanish Mission
Construction:	2 storeys, reinforced concrete, iron roof 4 shop fronts Ground floor - plastered concrete finish, part hardboard lined First floor - plaster finish
Cost:	£6800 (contract)
Building permits:	1962 - 3 permits for work on offices and dental surgery 1963 - office alterations and dental surgery work 1971 - office suite, \$430 See <u>www.napierplanning.govt.nz</u> (click 'property info' link)
Original owner & Function:	FW Triggs & J Hindmarsh Estate Private hotel
Current owner & Function:	L E Soanes/ P & S Jex Blake/ P & K Van Radars/ M.C Trotter C Toomey/Pharaoh Properties Ltd Shops
Occupied by:	
	Indiga Fashions Wayne Kerrick Hairdressers Trotter Photography Advanced Dental Lab Sappho & Heath Coffee Shop Rendevous Ice – Cream Cafe
Historic Places Trust classification:	Wayne Kerrick Hairdressers Trotter Photography Advanced Dental Lab Sappho & Heath Coffee Shop
	Wayne Kerrick Hairdressers Trotter Photography Advanced Dental Lab Sappho & Heath Coffee Shop Rendevous Ice – Cream Cafe
classification:	Wayne Kerrick Hairdressers Trotter Photography Advanced Dental Lab Sappho & Heath Coffee Shop Rendevous Ice – Cream Cafe 2 <u>Building File</u>

### 77 Colenso House

Written references:	Daily Telegraph 26/1/32 - plans prepared for new building 6/7/32 - tenders called for building 7/9/32 - contract let 17/12/32, 11/2/33 and 29/3/33
Historical notes:	Known as the Arcadia before the quake 1932 - rebuilt as the 'County Hotel'
	1980s - upper floor operated as flats
	1995 - upgraded into quality apartments
	Known for some years as Colenso Chambers
District Plan:	Heritage Item Number 69 in Appendix 13



## 78 Hope Building

Name of Building:	Hope Building
Street Address:	226 Emerson Street
Legal Description:	Lot 2 DP 11892
Architect:	Finch & Westerholm (Napier)
Builder:	R Northe & Sons
Date of completion:	1933
Style:	
Construction:	Single storey, reinforced concrete front reinforced concrete piers & brick panels concrete floors Ground floor - 13'6" stud, plaster & hardboard lined First floor - unlined concrete & brick
Cost:	£1400 (contract)
Building permits:	1932 - building, £1400 1965 - alter shopfront, £150 1970 - alter shopfront, \$1551 with specifications 1973 - storage first floor, \$30 814 1975 - extension and alterations with specifications See <u>www.napierplanning.govt.nz</u> (click 'property info' link)
Original owner & Function:	R Northe & Sons Shops
Current owner & Function:	Harrison Family Trust Shop & Apartment
Occupied by:	Craftlands
Plans in existence:	Building File 'X504' 1932 - 2 sheets 1965 - alter shopfront, £150 1970 - 4 sheets alterations to shops 1973 - 11 sheets alterations
Photo references:	Art Deco Trust - 1989 exterior (colour)
Written reference:	
Historical Notes:	
District Plan:	Heritage Item Number 70 in Appendix 13

## 78 Hope Building



#### 79 Northe & Sons

Name of Building:	Northe & Sons
Street Address:	232-234 Emerson Street
Legal Description:	Lot 1 DP 11892
Architect:	Finch & Westerholm - re-instatement
Builders:	
Date of completion:	1921 - approximate 1932 - reconditioned
Style:	
Construction:	2 storey, reinforced concrete, flat roof - concrete 2 shop fronts Ground floor - 13' stud concrete floor
Cost:	£1321 (contract)
Building permits:	1931 - reconditioning, £1321 1951 - addition of storeroom, £787 1970 - alter shopfront, \$800 1985 - remove part of internal wall between shops, \$2500 See <u>www.napierplanning.govt.nz</u> (click 'property info' link)
Original owner & Function:	R Northe & Sons Shops and housing
•	
Function: Current owner &	Shops and housing K W Clark & G Holden
Function: Current owner & Function:	Shops and housing K W Clark & G Holden Shops & Apartment Sophies Boutique
Function: Current owner & Function: Occupied by:	Shops and housing K W Clark & G Holden Shops & Apartment Sophies Boutique Photoz Plumbing & Drainage
Function: Current owner & Function: Occupied by:	Shops and housing K W Clark & G Holden Shops & Apartment Sophies Boutique Photoz <u>Plumbing &amp; Drainage</u> 1932 - 1 sheet of plans <u>Building File</u>
Function: Current owner & Function: Occupied by:	Shops and housing K W Clark & G Holden Shops & Apartment Sophies Boutique Photoz Plumbing & Drainage 1932 - 1 sheet of plans Building File 1931 - 1 sheet Natusch Partnership File F/S Finch
Function: Current owner & Function: Occupied by: Plans in existence:	Shops and housing K W Clark & G Holden Shops & Apartment Sophies Boutique Photoz Plumbing & Drainage 1932 - 1 sheet of plans Building File 1931 - 1 sheet Natusch Partnership File F/S Finch
Function: Current owner & Function: Occupied by: Plans in existence: Photo references:	Shops and housing K W Clark & G Holden Shops & Apartment Sophies Boutique Photoz Plumbing & Drainage 1932 - 1 sheet of plans Building File 1931 - 1 sheet Natusch Partnership File F/S Finch

### 79 Northe & Sons



Name of Building:	Former Stevens Building
Street Address:	242-246 Emerson Street
Legal Description:	Lot 1 DP 15645
Architect:	HI Doherty
Builder:	Holder Bros
Date of completion:	1932
Style:	Art Deco
Construction:	single storey, reinforced concrete lean to roof - iron concrete floor 5 shop fronts
Cost:	£1200 (contract)
Building permits:	1932 - building, £1200 1961 - 2 permits, \$1108 & store, \$2838 1967 - alterations, \$11 482 See <u>www.napierplanning.govt.nz</u> (click 'property info' link)
Original owner & Function:	Stevens Shops
	51045
Current owner & Function:	T & J Jeffery Shops
	T & J Jeffery
Function:	T & J Jeffery Shops Sandbar Brents Tots & Toyland
Function: Occupied by:	T & J Jeffery Shops Sandbar Brents Tots & Toyland
Function: Occupied by: Plans in existence:	T & J Jeffery Shops Sandbar Brents Tots & Toyland Always Hair <u>Daily Telegraph</u> 21/1/33 - shop front
Function: Occupied by: Plans in existence:	T & J Jeffery Shops Sandbar Brents Tots & Toyland Always Hair <u>Daily Telegraph</u> 21/1/33 - shop front Carnival Issue <u>Art Deco Trust</u>
Function: Occupied by: Plans in existence: Photo references:	T & J Jeffery Shops Sandbar Brents Tots & Toyland Always Hair <u>Daily Telegraph</u> 21/1/33 - shop front Carnival Issue <u>Art Deco Trust</u>

### 80 Former Stevens Building





#### 81 Provincial Hotel

Name of Building:	Provincial Hotel
Street Address:	256-262 Emerson Street
Legal Description:	Lot 1 DP 6113, Pt Lot 1 DP 5184
Architect:	Finch & Westerholm (Napier)
Builder:	Holder Bros
Date of completion:	1932
Style:	Spanish Mission
Construction:	Single storey, reinforced concrete, hipped roof, timber and CGI Basement - 8' stud, concrete floor Ground floor - 11'6" stud, timber floor
Cost:	£6700 (contract)
Building permits:	<ul> <li>1931 - 3 temporary permits, £650</li> <li>1932 - hotel, £6700 with specifications</li> <li>1967 - alterations, £2780 with specifications</li> <li>1970 - alterations for restaurant, \$6000</li> <li>1971 - alter bedroom wing, \$6000 with specifications</li> <li>1972 - alterations, \$4000 with specifications</li> <li>1972 - 2 permits, alterations, \$4000 &amp; \$10 000</li> <li>1977 - alter shop front, \$1347</li> <li>1980 - new shop front Emerson Street, \$3000</li> <li>1986 - alterations, \$1389 with specifications</li> <li>See www.napierplanning.govt.nz (click 'property info' link)</li> </ul>
Original owner & Function:	T Heath Hotel
Current owner & Function:	Brett and Kay Burgess Hotel/Shops
Occupied by:	Starving Artist café Raymond Michael Provincial Hotel
Historic Places Trust classification:	2

#### 81 Provincial Hotel

Plans in existence:	Building File 'X151' 1932 - 7 sheets 1954 - 7 sheets proposed first floor, shops & bedrooms with specifications 1967 - 4 sheets 1970 - plans 1971 - 4 sheets 1986 - plans 1990 - 5 sheets alterations to public bar Natusch Partnership File D/S Finch
	1932 - plans
Photo references:	<u>Daily Telegraph</u> 21/1/33 - corner facade 12/5/90 - entranceway (colour)
	<u>Art Deco Napier – 5<sup>th</sup> Edition</u> pg 63- facade details (colour)
	<u>Napier Carnival Book</u> pg 22- 1933 - exterior
	<u>The Art Deco City – 3<sup>rd</sup> Edition</u> Pg 21 – door detail
	<u>The New Napier – 2<sup>nd</sup> Edition</u> Pg 39
Written references:	Daily Telegraph 28/5/32 - tenders called for building 16/6/32 - contract let, detailed description of proposed building 31/12/32 - building completed other references – 12/3/32, 15/6/32, 17/9/36, 10/12/32 and 31/12/32
Historical notes:	Original finish was pink plaster with lettering in buff Dining room featured a decorative mural by WE Gunn incorporating Maori motifs 1935 - Heath sold to Gleeson, 14 500 pounds 1936 - Gleeson sold to Sunshine Brewery Co, £14 750 1954 - Sunshine Brewery Co sold to Provincial Hotel, £27 500 1971 - Provincial Hotel sold to Burgess & Wilson, \$110 000 1990 - alterations to restore old ceiling 1990 - re-opened featuring a lot of interior glass and mirrors Original plaster ceiling hidden for 20 years 2001 – Corner bar remodelled
District Plan:	Heritage Item Number 75 in Appendix 13

### 81 Provincial Hotel





#### 82 Concord House

Name of Building:	Concord House
Street Address:	269-279 Emerson Street
Legal Description:	Pt Lot 1 DDP 641
Date of completion:	1934
Style:	
Construction:	single storey, reinforced concrete front, reinforced concrete & brick panels 13'6" stud, plaster finish, timber floor
Cost:	
Building permits:	1972 - shop fronts, \$7500 See <u>www.napierplanning.govt.nz</u> (click 'property info' link)
Original owner & Function:	Shops
Current owner & Function:	Wallace Property Company Ltd Shops
Occupied by:	Ishoka Hair Affe Cafe + 2 other shops
Plans in existence:	
Photo references:	<u>Art Deco Trust</u> 1989 - exterior (colour)
Written references:	Daily Telegraph 28/12/32, 28/2/33, 16/1/34 and 9/2/34
Historical notes:	
District Plan:	Heritage Item Number 77 in Appendix 13

### 82 Concord House



### 83 Methodist Trustees Building

Name of Building:	Methodist Trustees Building
Street Address:	251a Emerson Street
Legal Description:	Pt TS 200
Architect:	Finch & Westerholm (Napier)
Builder:	WJ Rood
Date of completion:	1932
Style:	Spanish Mission
Construction:	single storey, reinforced concrete, gable roof, timber and iron, 4 skylights 2 shopfronts 14' stud, plaster finish
Cost:	£1600 (contract)
Building permits:	1931 - reinstate shops, £1600 See <u>www.napierplanning.govt.nz</u> (click 'property info' link)
Original owner & Function:	Methodist Church of New Zealand Retail premises
Current owner & Function:	Methodist Church of New Zealand Shops & offices
Occupied by:	Purple Patch Vodafone
Plans in existence:	
Photo references:	<u>Art Deco Trust</u> 1989 - exterior (colour)
Written references:	Daily Telegraph 29/4/31 - tenders called for reconditioning other references – 1/10/31 & 10/11/31
Historical notes:	
District Plan:	Heritage Item Number 74 in Appendix 13

# 83 Methodist Trustees Building



## 84 Boylands

Name of Building:	Boylands
Street Address:	245-247 Emerson Street
Legal Description:	Lot 1 DP 27839
Architect:	Finch & Westerholm (Napier)
Builder:	Holder Bros
Date of completion:	1932
Style:	Spanish Mission
Construction:	2 storeys, reinforced concrete front & piers brick panels, hipped flat roof, CGI & concrete ground floor - 12' stud
Cost:	£1962 (contract)
Building permits:	1932 - shop, £1962 with specifications 1967 - alter shop front, £288 1976 - restaurant, \$3400 1984 - alterations, \$10 000 1989 - alterations including installation of steel braces \$18 000 See www.napierplanning.govt.nz (click 'property info' link)
Original owner & Function:	Boyland Shop & business premises
Current owner &	J & J Langdon/ A & G Dixon/ M & M Woodall Shops & Apartments
Function:	Shops
Occupied by:	Health & Sports Nutrition Centre Wrapture
Plans in existence:	<u>Building File 'X43'</u> 1932 - 3 sheets original plans 1967 - 1 sheet 1984 - plans 1989 - 3 sheets
Photo references:	<u>Art Deco Trust</u> 1989 - exterior (colour)
Written references:	<u>Daily Telegraph</u> 30/2/32 - start made on building, small portion of old building being incorporated 11/11/31

Historical notes: 1939 - sold for £4575 1999 – third floor added to apartment conversion

District Plan:

Heritage Item Number 74 in Appendix 13



Name of Building:	Loo Kee & Co
Street Address:	239 Emerson Street
Legal Description:	Lot 1 DP 6805
Architect:	JT Watson (Napier)
Builder:	AB Davis & Sons
Date of completion:	1940
Style:	Art Deco
Construction:	2 storeys, reinforced concrete front reinforced concrete piers & brick panels ground floor - 12'6" stud, plaster finish first floor - 9' stud, fibrous plaster finish
Cost:	£4400 (contract)
Building permits:	1939 - shop & dwelling £4400 1971 - alter ceiling \$600 See <u>www.napierplanning.govt.nz</u> (click 'property info' link)
Original owner & Function:	A Young & Co Fruit shop
Current owner & Function:	Humphreys Trustees Apartment & Shop
Occupied by:	Bernina Complements
Plans in existence:	
Photo references:	<u>Art Deco Trust</u> 1989 - exterior (colour)
Written references:	
Historical notes:	1994 - rear damaged by fire & reinstated
District Plan:	Heritage Item Number 73 in Appendix 13

### 85 Loo Kee & Co



## 86 Mid-City Plaza

Name of Building:	Mid-City Plaza
Street Address:	205 Emerson Street and 123-141 Dickens Street
Legal Description:	Lot 1 DP 21781
Architect:	EA Williams (Napier)
Builder:	SJ Crabbe
Date of completion:	1920-25 Dickens Street 1932 - reconditioned 1933 - Emerson Street
Construction:	2 storeys reinforced concrete, Dickens Street single storey, Emerson Street
Cost:	£2000 (reconditioning)
Building permits:	1932 - reinstatement of shops, £680, main building, £766 with specifications, petrol station & shop, £700 1967 - alter Dickens Street premises, £7000 1968 - alterations to Emerson Street premises, £7000 1971 - alteration to corner shop, \$2000 1974 - alterations to whole block, \$360 000, with specifications 1980 - public toilets, \$6000 1984 - erect shops, \$200 000 1986 - construction of plaza, \$123 817 See www.napierplanning.govt.nz (click 'property info' link)
Original owner & Function:	HB Farmers Shops & offices
Current owner & Function:	Durney Land Co Ltd Shops & offices
Occupied by:	Tremain Holiday Shoppe Designer Hair & Beauty Store Room Harolds Bakery Mag World Hive of Activity Surprise Surprise

Plans in existence:	Building File 'X603' 1986 - 15 sheets plans & specifications and QS report
	Building File 'X101' 1932 - 3 sheets for strengthening of Emerson building 1954 - 3 sheets plans for alterations 1968 - 2 sheets 1984 - 3 sheets Bay Plaza development
	Building File 'X102' 1931 - 1 sheet for petrol station 1938 - 9 sheets 1967 - 6 sheets 1968 - 2 sheets 1971 - 2 sheets 1974 - 16 sheets
	Natusch Partnership File D/SH8 1967-71 - alteration plans
Photo references	Daily Telegraph 21/1/33 - Tres Bon florist shop front, shop interior
	<u>Art Deco Trust</u> 1989 - Dickens Street exterior (colour)
Written references:	Daily Telegraph 26/8/31 - reinstatement of Dickens Street building commenced 9/4/32 - Dickens Street completed 29/7/32 and 1/12/32
Historical notes:	Facade of Emerson Street building originally left bare as grey cement.
	Long-run iron covering removed and original façade repainted 1990. A new extension, which replaced the Cosmopolitan Club replicated this facade.
District Plan:	Heritage Item Number 67 in Appendix 13

# 86 Mid-City Plaza





# 86 Mid-City Plaza



#### 87 Former Hotel Central

Name of Building:	Former Hotel Central
Street Address:	47-61 Dalton Street, 183-187 Emerson Street
Legal Description:	Pt Tn Sec 205
Architect:	EA Williams (Napier)
Builder:	H Faulknor
Date of completion:	1932
Style:	Art Deco
Construction:	3 storeys, reinforced concrete, flat concrete roof Ground floor - 14'6" stud plaster finish First floor - 12' stud plaster finish Second floor - 10'6"
Cost:	£21 976 (contract)
Building permits:	<ul> <li>1932 - hotel, £21 976, with specifications</li> <li>1948 - shop alterations, £150</li> <li>1964 - pharmacy, erect mezzanine, £ 625</li> <li>1966 - alterations to private bar, £1721</li> <li>1968 - mezzanine floor, \$500</li> <li>1970 - (2) alterations, \$850 &amp; \$1376</li> <li>1972 - alterations to lounge bar, \$12 800</li> <li>1984 - build gallery, \$2850</li> <li>1985 - alterations to walls, \$5000</li> <li>1988 - alter shop frontage, \$3000</li> <li>1990 - internal fit-out, \$2077 with specifications</li> <li>See www.napierplanning.govt.nz (click 'property info' link)</li> </ul>
Original owner & Function:	Napier Brewery Co Ltd Hotel
Current owner & Function:	John Common Family Trust/Water jump Bar & Grill Ltd/ JP Wilson Shops & Brothel
Occupied by:	Kleins Live Footage Country Touch OOMA Photoco Fire Cats & Candys Massage Parlour
Historic Places Trust classification:	1

Plans in existence:	Building File 'X40' 1931 - 17 sheets original plans 1948 - plan 1964 - 1 sheet 1966 - 1 sheets 1968 - 2 sheets 1970 - 3 sheets 1972 - 2 sheets 1985 - 2 sheets 1988 - plans 1990 - 8 sheets <u>Natusch Partnership Files D/S C4</u> 1931 - plans
Photo references:	<u>Berry Library HB Museum</u> 1930s - interior of dining rooms
	<u>#6068</u> 1930s - newly finished building
	<u>W 90(c)</u> hotel under construction
	'A Place Under the Sun' Napier Rebuilt interior of hotel room
	Daily Telegraph 21/1/33 - corner shop front 12/5/90 - upper storey and balcony (colour) 24/7/90 - interior and exterior
	<u>Art Deco Napier- 5<sup>th</sup> Edition</u> pg 31& 32 - exterior, details, roof lights (colour)
	<u>The Art Deco Architecture of Napier</u> pg 55-58 facade, entrance, balcony details, staircase
	<u>Art Deco Trust</u> 1989 - interior column capital 1930 - dining room
	<u>The Art Deco City – 3<sup>rd</sup> Edition</u> Pg 10 – details and upper floor elevation
	<u>The City Beautiful 1933</u> Pg 8
	<u>The New Napier – 2<sup>nd</sup> Edition</u> Pg 40

Written References:	<u>Daily Telegraph</u> 31/7/31, 23/12/31 and 2/12/32 14/3/89 - nightclub going in on the 1st floor of the hotel
Historical notes:	Original finish buff picked out in dark brown, pale blue and other colours, green window frames Building planned with addition of 3rd and possibly 4th storey in mind 1946 - sold for £33 000 1983 - sold for \$490 000 1983-84 - shop units sold
	HB Museum Library Scrap Book # 1 1984 - upgrading to provide licensed cafe on ground floor (Cheers) and the Captain Hook restaurant on the 1st floor. Art Deco features using yellow, mauve, plum scheme
	1980s prominent colours were yellow, brown, pink, green and white. 1990 - received grant for repainting facade from Napier City Council \$2100 1990 - August, supreme award from Art Deco Trust 25/7/90 - Countrywide official opening.
	Art Deco Walk notes: - originally dining room had painted friezes depicting Maori legends above dark panelling. Pressed metal ceiling on verandah only true Art Deco veranda ceiling in Napier.
	1994 - plaque installed in street Known from 1990 to 2001 as the Countrywide Bank Building 2002 – Art Deco Trust supreme award for restoration of the upper floor
	The original hardware (door pulls, door knob sets, radiator grilles and two light fittings from the stair landing) were removed in 2000. The bronze door knobs had HC cast into them as did the pulls on the entrance doors (see the pulls on the Provincial Hotel which have PH cast in the same way and are of the same design).
	In 2004 two pairs of Art Deco pulls from the Williams & Kettle Building (demolished 1975), were presented to the Hotel Central by the Art Deco Trust and were installed on the front doors (they are a similar quality to the originals but are a different design). The Art Deco Trust holds an original wardrobe door knob and escutcheon.
District Plan:	Heritage Item Number 25 in Appendix 13

### 87 Former Hotel Central



### 88 CB Hansen Building

Name of Building:	CB Hansen Building
Street Address:	73-81 Dalton Street
Legal Description:	Lot 3 DP 21781
Architect:	Finch & Westerholm (Napier)
Builder:	JJ Lee
Date of completion:	1933
Style:	Art Deco
Construction:	2 storeys, reinforced concrete front reinforced concrete piers & brick panels
Cost:	£3250 (contract)
Building permits:	1933 - building, £3250 1940 - alterations to first floor, conversion to flat, £600 1954 - shop alterations, £885 1959 - alterations, £403 See <u>www.napierplanning.govt.nz</u> (click 'property info' link)
Original owner & Function:	CB Hansen automotive electrical shop, radio studio on first floor
Current owner & Function:	Nakamura Rental Partnership Shops & Offices
Occupied by:	Neo Computing Ltd Asian Food Market Jelly Bean Breweries
Plans in existence:	<u>Building File 'X81'</u> 1933 - 6 sheets 1959 - 2 sheets
	<u>Natusch Partnership File D/S Finch</u> 1932 - plans
Photo references:	<u>Art Deco Trust</u> 1989 - exterior (colour) 1989 - shop front, The Hair Corporation (colour), shop front 'Brian Athea Antiques' (colour)
Written references:	Daily Telegraph 14/12/32 - tenders called for building 1/2/33 and 9/2/33

#### 88 CB Hansen Building

Historical notes: 1995 –2002 top floor converted to restaurant (now offices) This building housed Napier's first radio station

District Plan: Heritage Item Number 28 in Appendix 13



Name of Building:	Masson House
Street Address:	66-82 Dalton Street
Legal Description:	Lot 1 & 2 DP 6057
Architect:	EA Williams (Napier)
Builder:	WM Angus
Date of completion:	1932
Style:	Art Deco
Construction:	2 storeys, reinforced concrete
Cost:	£5982 (contract)
Building permits:	<ul> <li>1932 - building, £5982, with specifications, additions to shop, £285</li> <li>1965 - new shop front</li> <li>1972 - alterations, \$4000 with specifications</li> <li>1980 - alter shop front, \$6455 with specifications</li> <li>See www.napierplanning.govt.nz (click 'property info' link)</li> </ul>
Original owner &	Masson Buildings Ltd
Function:	Business premises
Function: Current owner & Function:	Business premises R & J Pratt Shops & offices
Current owner &	R & J Pratt
Current owner & Function:	R & J Pratt Shops & offices Credit Union HB Café Graaze Napier Taxation Services

### 89 Masson House

Photo references:	Daily Telegraph 21/1/33 - shop front, electrical shop, shop interior
	<u>The Art Deco Architecture of Napier</u> pg 65 - above verandah pg 66 - main entrance pg 67 - skylight pg 68 - detail of small foyer showing original light fitting and zig-zag motif
	<u>Art Deco Trust</u> 1989 - exterior (colour)
Written references:	<u>Daily Telegraph</u> 16/12/31 - tenders called for building 9/1/32 - contract let for building other references – 10/10/31 & 6/1/32
Historical Information	Entrance and stairs are still intact
District Plan:	Heritage Item Number 27 in Appendix 13



Name of Building:	CD Cox
Street Address:	58 Dalton Street
Legal Description:	Pt TS 206
Architect:	JA Louis Hay (for the restoration)
Builder:	EF Ferguson
Date of completion:	1926 (approximately) 1934 - restoration
Style:	
Construction:	2 storeys, reinforced concrete
Cost:	
Building permits:	1945 - alterations, specifications only 1960 - alter offices, £800 with specifications 1969 - new roof, \$1644 1985 - alter verandah, \$3500 1989 - erect illuminated sign over verandah, \$1000 1990 - new shop front, \$3500 See <u>www.napierplanning.govt.nz</u> (click 'property info' link)
Original owner & Function:	Unknown but 1927-28 occupied by Frederick Bohm, cook. Owned by the Murdoch family from 1929 –1934 where the premises operated as dining rooms.
Current owner & Function:	P & M Cox Family Trust Travel Agents
Occupied by:	Cox World Travel
Plans in existence:	Building File 1945 - 1 sheet 1959 - 9 sheets for alterations
	<u>Natusch Partnership File D/S Hay</u> 1934 - plans 1959-69 - office alterations
Photo references:	<u>HB Museum</u> Photo of the building still standing after the earthquake no 7027. <u>Art Deco Trust</u> 1989 - exterior (colour)

Historical notes:

North wall has large sign 'Murdochs Vienna Bakery', which must have been painted before E & D building was built in 1929, and was revealed briefly when E & D building was demolished and replaced by Hallensteins building.

District Plan:


Heritage Item Number 26 in Appendix 13



#### 91 Welsford's

Name of Building:	Welsford's
Street Address:	157-161 Emerson Street
Legal Description:	Pt Lot 1 DP 4614
Architect:	C Tilleard Natusch & Sons
Builder:	Reid Bros (Hastings)
Date of Completion:	
Style:	
Construction:	single storey, reinforced concrete front reinforced concrete & brick 2 shop fronts 13'9" stud, plaster finish
Cost:	£2230 (contract)
Building permits:	1932 - building, £2230 1975 - alter shopfront, \$40 000 See <u>www.napierplanning.govt.nz</u> (click 'property info' link)
Original owner & Function:	S Welsford Shops & offices
Current owner & Function:	B & I Keller Shops & apartment
Occupied by:	Jay Jays Vortex
Plans in existence:	<u>Building File 'X252'</u> 1932 - 5 sheets 1975 - plans
	<u>Natusch Partnership File D/S W1</u> 1932 - plans
Photo references:	<u>Daily Telegraph</u> 21/1/33 - shop interior
	<u>Art Deco Trust</u> 1989 - exterior (colour)
Written references:	<u>Daily Telegraph</u> 23/7/32 - tenders called for building 11/8/32
District Plan:	Heritage Item Number 60 in Appendix 13

### 91 Welsford's



## 92 Lockyer's

Name of Building:	Lockyer's
Street Address:	153-155 Emerson Street
Legal Description:	Lot 1 DP 5160
Architect:	C Tilleard Natusch & Sons (Napier)
Builder:	WM Angus
Date of completion:	1932
Style:	Art Deco
Construction:	2 storeys, reinforced concrete, flat roof, concrete ground floor - 13'9" stud, plaster finish first floor - 11' stud, plaster finish
Cost:	£3970 (contract)
Building permits:	<ul> <li>1932 - building, £3970 with specifications</li> <li>1941 - convert first floor to flat with specifications and plan</li> <li>1951 - addition of testing room with plan and specifications</li> <li>1959 - alterations, £2000 with specifications</li> <li>1959 - shop front, £4000</li> <li>1974 - alterations for Hugh Wrights, \$20 000</li> <li>1989 - alter shopfront, \$3600</li> <li>1989 - alterations, \$33 000 with specifications</li> <li>See www.napierplanning.govt.nz (click 'property info' link)</li> </ul>
Original owner & Function:	FH Lockyer Music & radio shop
Current owner & Function:	B Searle & L Lewis Shops & apartments
Occupied by:	Digital Mobile Strandbags
Plans in existence:	Building File 'X272'1932 - 7 sheets1959 - 3 sheets alterations1974 - 1 sheet alterations and additions to Hugh WrightsNatusch Partnership File D/S L31932 - plans1949 - plansD/S B41959 - plans

D/S H11 1970 - shop alterations

Photo references:

Daily Telegraph 21/1/33 – exterior 24/6/39

<u>Art Deco Trust</u> 1989 - exterior (colour)

<u>The New Napier – 2<sup>nd</sup> Edition</u> Pg 31

Written references: Daily Telegraph 21/6/32 - tenders called for building 26/11/32 - building completed 18/6/32 and 11/10/32

Historical notes: Originally buff finish relieved by decoration in orange & black (Lockyer's trading colours). Panels below columns on facade painted dark brown 1995 - Re-painted with chevrous painted on pilasters to reproduce original colour treatment 2002 – Reproduction of original sign installed and paid for by Tom Lockyer's three daughters

District Plan:

Heritage Item Number 57 in Appendix 13



### 93 Rice's Building

Name of Building:	Rice's Building
Street Address:	143-147 Emerson Street
Legal Description:	Lot 1 DP 14390
Architect:	Finch & Westerholm (Napier)
Date of completion:	1929
Style:	Stripped Classical with Art Deco lettering
Construction:	2 storeys, reinforced concrete & brick, gable roof, corrugated iron
Cost:	£2600 (contract)
Building permits:	1932 - building, £2600 with specifications 1966 - conversion to Beck's Pharmacy, £1100 1971 - alter shop front, \$1200 1976 - verandah, \$3520 1984 - reinstate fire damage, \$55 000 with specifications See <u>www.napierplanning.govt.nz</u> (click 'property info' link)
Original owner & Function:	F Rice Shops & offices
Current owner & Function:	R & W Snijders Shops & apartment
Occupied by:	Footloose Global Village
Plans in existence:	Building File 'X282' 1929 - 3 sheets original drawings 1932 - 2 sheets 1966 - 4 sheets 1976 - 1 sheet 1984 - 4 sheets <u>Natusch Partnership File D/S Finch</u> 1932 plans
Photo references:	Daily Telegraph 1932 - exterior 21/1/33 - shop front 12/5/90 - upper facade (colour)
Written references:	Daily Telegraph 19/10/32 - building completed facade surmounted by 2 ornamental urns pale buff finish other references – 8/3/32 & 23/3/32

Historical notes:

Marsden Book Company was a long term occupant

District Plan:

Heritage Item Number 54 in Appendix 13



## 94 Former Triggs & Morgan Building

Name of Building:	Former Triggs & Morgan Building
Street Address:	131 Emerson Street
Legal Description:	Pt Lots 1 & 2 DP 5288
Architect:	Finch & Westerholm (Napier)
Builder:	JH Williams & Co
Date of completion:	1932
Construction:	single storey, reinforced concrete 11'9" stud plaster finish
Cost:	£1750
Building permits:	1932 - building, £1546 1964 - shop front, £500 1969 - additions and alterations, \$15 720 with specifications 1972 - HB & Gisborne savings bank, \$1000 with specifications 1975-6 - extend premises, \$189 223 with specifications 1987 - shopfront alterations, \$11 000 with specifications See <u>www.napierplanning.govt.nz</u> (click 'property info' link)
Original owner & Function:	Mrs MM Triggs & Miss E Morgan Shops
Current owner & Function:	JG & PB Properties Shop
Occupied by:	Pharmacy
Historic Places Trust classification:	2
Plans in existence:	<u>Building File 'X521'</u> 1932 - 1 sheet original plans 1964 - 1 sheet plans, shopfront 1968 - 5 sheets alterations and additions 1972 - 2 sheets of alterations 1975-6 - 19 sheets alterations 1987 - 3 sheets plans
Photo references:	Daily Telegraph Carnival Issue
Written references:	Daily Telegraph 30/7/32 - tenders called for building 6/7/32, 15/10/32 and 8/12/32
Historical notes:	1993 - facade restored
District Plan:	Heritage Item Number 52 in Appendix 13 213

# 94 Former Triggs & Morgan Building



Name of Building:	Hurst's Building
Street Address:	125 Emerson Street
Legal Description:	Lot 2 DP 5244
Architect:	Finch & Westerholm (Napier)
Builder:	L Thomas
Date of completion:	1932
Style:	Art Deco
Construction:	2 storey reinforced concrete hipped roof at front
Cost:	£2800 (contract)
Building permits:	<ul> <li>1931 - building, £2800 with specifications</li> <li>1943 - alterations for Hurst, £200</li> <li>1961 - reconstruct building, £4950 with specifications</li> <li>1962 - modernise shop, £500</li> <li>1966 - alter shop, £ 9000 with specifications</li> <li>1966 - new mezzanine, £1200</li> <li>1967 - additions, £1800</li> <li>1968 - alterations. \$500</li> <li>1983 - fire damage first floor, \$93 000</li> <li>1984 - alterations, move wall, \$139 000</li> <li>See www.napierplanning.govt.nz (click 'property info' link)</li> </ul>
Original owner & Function:	AB Hurst & Son Photography shop & studio
Current owner & Function:	Peter Hurst Shop
Occupied by:	Napier Sportsworld
Plans in existence:	Building File 1931 - 1 sheet plans for storeroom addition
	Building File 'X127' 1932 - 2 sheets 1955 - 2 sheets 1961 - 2 sheets 1962 - 2 sheets 1966 - 10 sheets drawings and plans Natusch Partnership File D/S Finch 1932 - plans

## 95 Hurst's Building

Photo references:	<u>Berry Library HB Museum</u> 1931 - quake damage to original building
Written references:	Daily Telegraph 7/1/32
Historical notes:	Space in upper floor offered to HB Art Society to store prints and reproductions in safety - all destroyed in post-quake fire
	This was possibly the first Art Deco building to be constructed in the Napier CBD.
District Plan:	Heritage Item Number 51 in Appendix 13



### 96 Clausens Building

Name of Building:	Clausens Building
Street Address:	105-111 Emerson Street
Legal Description:	Pt Lots 1-4 DP 5325, Lot 2 DP 8905
Architect:	1932 - Finch & Westerholm (Napier) 1955 - reconditioned by RG Talboys
Builder:	Burlington Bros & McMillan
Date of completion:	1932 & 1955
Style:	Spanish Mission (originally)
Construction:	single storey, reinforced concrete front, reinforced concrete & brick panels, hipped roof, timber & iron
Cost:	£3500 (contract)
Building permits:	<ul> <li>1932 - 2 shops, £3500 with specifications</li> <li>1933 - additions, £290</li> <li>1936 - additions, £1198</li> <li>1955 - major alterations, £7985 with specifications, facade altered</li> <li>1959 - alterations, specifications only</li> <li>1966 - alterations, £5172 with specifications</li> <li>1966 - heating and ventilation equipment, £3200</li> <li>1976 - convas roof, \$1000</li> <li>1983 - reinstate fire damage, \$93 000</li> <li>1988 - join shops, \$139 000 with specifications and plans</li> <li>See www.napierplanning.govt.nz (click 'property info' link)</li> </ul>
Original owner & Function:	Miss E Morgan & S Williams Est Shops
Current owner & Function:	Smith Family Trust Shops
Occupied by:	Pascoes /Paganini /Bargain Busters
Plans in existence:	Building File 'X251' 1932 - 2 sheets 1935 - 2 sheets of original drawings 1945-50 - 4 sheets of additions 1955 - 4 sheets 1959 - 1 sheet 1966 - 4 sheets <u>Natusch Partnership File D/S Finch</u> 1932 plans

## 96 Clausens Building

Photo references:	<u>Daily Telegraph</u> 21/1/33 - shop fronts (Clausen & Snaddons), shop interiors
	Berry Library HB Museum 1933 - early collection exterior
	<u>The New Napier – 2<sup>nd</sup> Edition</u> Pg 32
Written references:	<u>Daily Telegraph</u> 14/10/32 - building completed/Clausens (occupier) opened 30/4/36 and 14/10/32
Historical notes:	1950 - Williams sells to Woolworths, £45 000 1955 - original Spanish Mission Facade removed and replaced with a plain façade 2002 – DEKA department store closed and ground floor divided into 3 smaller shop units
District Plan:	Heritage Item Number 49 in Appendix 13



# 96 Clausens Building



## 97 Emerson Building

Name of Building:	Emerson Building
Street Address:	93 Emerson Street
Legal Description:	Lot 1 DP 8905
Architect:	Finch & Westerholm (Napier)
Date of Completion:	1931
Style:	Spanish Mission
Construction:	2 storeys, reinforced concrete hipped roof of timber & iron
Cost:	£3000 (contract)
Building permits:	1963 - alterations, £654 1968 - alterations to front, \$3145 1969 - alterations for flats, \$920 1989 - alterations to Pharmacy, \$130 000 with specifications See <u>www.napierplanning.govt.nz</u> (click 'property info' link)
Original owner & Function:	HA Pirie Shop
Current owner & Function:	Gahagans Properties Ltd Shop
Occupied by:	Dymocks
Plans in existence:	Building File 84-11-093 1983 - 7 sheets for alterations
	<u>84-11-815</u> 1963 - 2 sheets 1968 - 4 sheets
Photo references:	Berry Library HB Museum 1931 - building during restoration
	<u># W 46 (a)</u> 1936 - completed building

#### 97 Emerson Building

<u>Art Deco Napier – 5<sup>th</sup> Edition</u> pg 55 - upper facade (colour)


Daily Telegraph 21/1/33 - J Wrag shoe seller shopfront 11/12/89 - refurbished building

<u>Art Deco Trust</u> upper facade 1989 - shop front and facade (colour)

- Written references:Daily Telegraph16/12/32 tenders called for building<br/>28/10/32
- Historical notes: 1958 sold for £17 000 1990 - August, received Supreme Award from Art Deco Trust for building preservation

District Plan:

Heritage Item Number 46 in Appendix 13



#### 98 McGruers

Name of Building:	McGruers
Street Address:	67-91 Emerson Street
Legal Description:	Pt Lots 4-6 DP 3408, Pt 1 DP 6120, Pt sec 213 SO5008 & Pt Lots 1 & 2 DP 205
Architect:	C Tilleard Natusch & Sons (Napier)
Builder:	WM Angus
Style:	Spanish Mission
Date of completion:	1932
Construction:	2 storeys, reinforced concrete front, reinforced concrete & brick panels flat roof, concrete floors, 1 shop front Basement - 8' stud, plaster finish Ground floor - 14' stud First floor - 12' stud, plaster finish
Cost:	£9846 (contract)
Building permits:	1932 - building, £9846 1947 - alterations, £300 1960 - alterations, £1745, addition, £9657 with specifications 1967 - alterations to first floor, £5498 with specifications 1970 - new shop front, \$7000 1972 - alter shopfront, \$7000 1981 - integrate stores, \$6300 See www.napierplanning.govt.nz (click 'property info' link)
Original owner & Function:	McGruers 1932 Ltd Department store & offices
Current owner & Function:	HB (Unlimited Potential) Ltd Department store & Cafe
Occupied by:	Farmers Alfrescos
Historic Places Trust: classification:	2
Plans in existence:	Building File 'X136' 1932 - 11 sheets 1947 - 1 sheet alteration to first floor 1960 - 10 sheets, additions by Natusch & Sons Natusch Partnership File D/S MC2 1932 - plans 1946-60 - plans

Photo references:	Daily Telegraph 21/1/33 – shopfront other references – 1/10/38 & 25/10/38
	<u>Art Deco Trust</u> 1989 - exterior (colour)
	<u>The City Beautiful 1933</u> Pg 54
	<u>The New Napier – 2<sup>nd</sup> Edition</u> Pg 23
Written references:	Daily Telegraph 23/6/32 - tenders called for building other references – 24/3/32, 12/7/32, 15/10/32 and 21/10/32
Historical notes:	1994 - bronze plaque installed in street The date on the building is 1931, but this can't be correct. It could be that the new name of the company was McGruers (1931) Ltd. The balcony (which is now glazed in) was originally open and the front roof was tiled. Although the building was completed in 1932 the date 1931 is on the building. This may be because the firm was re- established as McGruers (1931) Ltd after the earthquake.

District Plan:

Heritage Item Number 44 in Appendix 13



## 99 Hannahs

Name of Building:	Hannahs
Street Address:	49 Emerson Street
Legal Description:	Lot 1 DP 15543
Architect:	EA Williams (Napier)
Builder:	Holder Bros
Date of completion:	1933
Construction:	Single storey, reinforced concrete, hipped roof
Cost:	£3000 (contract)
Building permits:	<ul> <li>1933 - building, £3000 with specifications</li> <li>1973 - dividing wall, \$1000</li> <li>1976 - alterations to shop front &amp; interior, \$17 500 with specifications</li> <li>1977 - refit store, \$14 000 with specifications</li> <li>1986 - additions &amp; alterations, retail development, \$107 500</li> <li>See www.napierplanning.govt.nz (click 'property info' link)</li> </ul>
Original owner & Function:	R Hannah & Co Shop & business premises
Current owner & Function:	IM Hannah & others Shops
Occupied by:	Hannah's Shoe Shop
Plans in existence:	<u>Building File 'X96'</u> 1933 - 2 sheet original drawings 1975-77 - 8 sheets 1986 - 10 sheets
	Natusch Partnership File D/S H1 1975-6 - alteration plans
Photo references:	Daily Telegraph 12/5/90 -detail of facade
	<u>Art Deco Trust</u> 1989 - exterior (colour) Facade identical to Hannahs Hastings Street shop
Written references:	Daily Telegraph 19/3/32 and 29/3/33
Historical Notes:	Original interior and shop front remodelled by Natusch Shattky Architects 1976
District Plan:	Heritage Item Number 43 in Appendix 13 224

### 99 Hannahs



Name of Building:	T & G Building
Street Address:	1 Emerson Street
Legal Description:	Lot 1 & 2 DP 6368
Architect:	Atkin & Mitchell (Wellington)
Builder:	WM Angus
Style:	Stripped Classical
Date of completion:	1935-36
Construction:	3 storeys, reinforced concrete, flat roof, concrete Ground floor - 16' stud, plaster finish First floor - 14' stud, plaster & gib board finish Second floor - 12'6" stud, plaster finish
Cost:	£30 000 (contract)
Building permits:	<ul> <li>1936 - erect building, £30 000</li> <li>1940 - alterations, £3500 with specifications</li> <li>1957 - alterations to first floor, specifications &amp; plan only</li> <li>1960 - alter flats to offices, £3904 with specifications</li> <li>1963 - refit shop, £1268</li> <li>1965 - alterations, £4469 with specifications</li> <li>1968 - alterations, \$1000 with specifications</li> <li>1969 - alter shopfront, \$820 with specifications</li> <li>1969 - alterations, \$1500</li> <li>1973 - alterations to convert flat to offices, \$3900 with specifications</li> <li>1986 - alter ground floor to restaurant, \$30 000</li> <li>1986 - construction of mezzanine \$4800</li> <li>See www.napierplanning.govt.nz (click 'property info' link)</li> </ul>
Original owner & Function:	Australian T&G Mutual Life Insurance Society Offices & flats
Current owner & Function:	M & P Burt Restaurant, Apartments
Occupied by:	The Governors Inn/ Apartments
Historic Places Trust classification:	1

	Building File 'X229' 1935 - 13 sheets original drawings 1940 - 1 original sheet, alterations 1960 - 7 sheets 1963 - shop alterations, 2 sheets 1965 - alterations, 5 sheets 1969 - 4 sheets 1973 - 2 sheets 1979 - ground floor survey plan 1986 - 5 sheets
Photo references:	<u>Art Deco Napier – 5<sup>th</sup> edition</u> pg 44 - exterior (colour) & interior lift detail
	Berry Library HB Museum 1935-50 - collection, numerous photos of exterior
	<u>The New Napier – 2<sup>nd</sup> Edition</u> Pg 12
Written references:	HB Museum Scrap Book #3 1987 - building renamed A & B
	<u>Daily Telegraph</u> 10/7/35, 1/2/36, 29/1/37, 12/7/39 (visit Art Deco Trust for entire list of references)
Historical notes:	The dome was originally unpainted copper, which quickly oxidised to a deep green
	<ul> <li>1987 - sold to B Buchanan, \$455 000</li> <li>1985 - last flat resident moved out</li> <li>1986 ground floor remodelled to restaurant</li> <li>1990 first floor converted to a conference centre</li> <li>2000 &amp; 2001 ground floor remodelled</li> <li>2003/04 Upper floors converted to apartments and two additional</li> <li>apartments built on the roof with the approval of the New Zealand</li> <li>Historical Places Trust and the Art Deco Trust.</li> </ul>
District Plan:	Heritage Item Number 41 in Appendix 13

# 100 T & G Building



Name of Building:	Dalgety's Building
Street Address:	105 Dickens Street
Legal Description:	Lots 1 & 2 DP 4400
Architect:	EA Williams (Napier)
Date of completion:	1926
Style:	Stripped Classical
Construction:	2 storeys, reinforced concrete
Cost:	£850
Building permits:	1973 - alterations, \$16 500 with specifications 1981 - alterations for radio station, \$96 325 with specifications 1985 - addition, \$6000 with specifications See <u>www.napierplanning.govt.nz</u> (click 'property info' link)
Original owner & Function:	Dalgety's Ltd Offices
Current owner & Function:	One Fine Day Ltd Radio Station & Shop
Occupied by:	Radio Network Ltd Pumpkin Patch
Historic Places Trust classification:	2
Plans in existence:	<u>Building File 'X69'</u> 1926 - 1 sheet 1973 - 2 sheets 1981 - 30 sheets
Photo references:	<u>The New Napier – 2<sup>nd</sup> Edition</u> Pg 20 & 47
	<u>The Art Deco City – 3<sup>rd</sup> Edition</u> Pg 17 – capital detail
Written references:	Daily Telegraph 17/11/38 & 3/9/38
Historical notes:	1980 - City Council attempted to have veranda installed
District Plan	Heritage Item Number 36 in Appendix 13

# 101 Dalgety's Building




Name of Building:	HB Farmers Garage
Street Address:	97 Dalton Street
Legal Description:	Lot 2 DP 21781
Architect:	EA Williams (Napier)
Builder:	SJ Crabbe
Style:	Streamline Moderne
Date of completion:	1931 - first reinstated 1938 - major rebuilding
Construction:	single storey, reinforced concrete
Cost:	£6000 (contract)
Building permits:	1931 - reinstate garage, £300 1938 - extensions, £6000 (pounds) 1971 - alter old panelbeating shop, \$2000 1980 - alterations, \$6000 1981 - remove walls & erect steel beam, \$2648 1985 - install shop front, \$700 See <u>www.napierplanning.govt.nz</u> (click 'property info' link)
Original owner & Function:	Hawkes Bay Farmers Co-op Garage
Current owner & Function:	J & D Finlay Shop
Occupied by:	Shanton
Plans in existence:	<u>Building File 'X102'</u> 1931 - 1 sheet 1938 - 9 sheets 1967 - 10 sheets for alterations 1980, 85 - plans <u>Natusch Partnership File D/S H8</u> 1938 - plans
	1967-71 - alterations
Photo references:	<u>Berry Library HB Museum</u> 1940 – exterior

## 102 HB Farmers Garage

Written reference:	<u>The New Napier – 2<sup>nd</sup> Edition</u> Pg 16
Historical notes:	Facade presently covered with steel roofing Original structure is almost certainly largely intact under steel cladding and shopfront
District Plan:	Heritage Item Number 30 in Appendix 13





#### 103 Waterworths

Name of Building:	Waterworths
Street Address:	54 Clive Square East
Legal Description:	Pt Lot 1 DP 1146
Architect:	Finch & Westerholm (Napier)
Builder:	Building Construction Co
Date of completion:	1934
Style:	
Construction:	single storey, reinforced concrete
Cost:	£427
Building permits:	1934 - erect business premises, £427 with specifications 1968 - alter shop, \$8400 with specifications 1985 - remove internal wall, \$750 See <u>www.napierplanning.govt.nz</u> (click 'property info' link)
Original owner: Function	JW Waterworth
Current Owner Function:	Waterworth Trust Shop
Occupied by	Harcourts
Plans in existence:	<u>Building File</u> 1934 - 1 sheet 1968 - 5 sheets
	<u>Planning File</u> 1934 - 1 sheet
Photo reference:	
Written references:	
Historical notes:	1985 - remodelled
District Plan:	Heritage Item Number 14 in Appendix 13

### 103 Waterworths



#### **104 Former State Theatre**

Name of Building:	Former State Theatre
Street Address:	110 Dickens Street
Legal Description:	Lot 1 DP 26516
Architect:	Finch & Westerholm (Napier)
Date of completion:	1933
Style:	Spanish Mission
Construction:	reinforced concrete
Cost:	
Building permits:	1933 - specifications only, building & alterations 1952 - alter corner facade, £645 with specifications 1962 - boiler house, £350 1965 - alter managers report, £130 See <u>www.napierplanning.govt.nz</u> (click 'property info' link)
Original owner & Function:	R Saunders Cinema
Current owner & Function:	Benjamin & Ellingham Partnership Shop
Occupied by:	Boise Office Solutions
Occupied by: Historic Places Trust classification:	Boise Office Solutions
Historic Places Trust	2 <u>Building File 'X213'</u> 1933 - 3 sheets originals 1952 - plans 1962 - plans 1965 - plans <u>Natusch Partnership File D/S Finch</u> 1933 - plans
Historic Places Trust classification:	2 <u>Building File 'X213'</u> 1933 - 3 sheets originals 1952 - plans 1962 - plans 1965 - plans <u>Natusch Partnership File D/S Finch</u> 1933 - plans 1971 - plans <u>Art Deco Napier – 5<sup>th</sup> edition</u> pg 53 - corner facade
Historic Places Trust classification: Plans in existence:	2 <u>Building File 'X213'</u> 1933 - 3 sheets originals 1952 - plans 1962 - plans 1965 - plans <u>Natusch Partnership File D/S Finch</u> 1933 - plans 1971 - plans <u>Art Deco Napier – 5<sup>th</sup> edition</u> pg 53 - corner facade <u>Berry Library HB Museum</u> 1930s - exterior at night
Historic Places Trust classification: Plans in existence:	2 <u>Building File 'X213'</u> 1933 - 3 sheets originals 1952 - plans 1962 - plans 1965 - plans <u>Natusch Partnership File D/S Finch</u> 1933 - plans 1971 - plans <u>Art Deco Napier – 5<sup>th</sup> edition</u> pg 53 - corner facade <u>Berry Library HB Museum</u>
Historic Places Trust classification: Plans in existence:	2 <u>Building File 'X213'</u> 1933 - 3 sheets originals 1952 - plans 1962 - plans 1965 - plans <u>Natusch Partnership File D/S Finch</u> 1933 - plans 1971 - plans <u>Art Deco Napier – 5<sup>th</sup> edition</u> pg 53 - corner facade <u>Berry Library HB Museum</u> 1930s - exterior at night <u>The Art Deco City – 3<sup>rd</sup> Edition</u>

### 104 Former State Theatre

Written reference:	<u>Daily Telegraph</u> 13/9/33, 20/9/33, 27/10/33 & 17/1/34
Historical Records:	The interior was an Art Deco style, which was remodelled in the 1950's when it had hemispheres attached to the walls.
District Plan:	Heritage Item Number 37 in Appendix 13



Name of Building:	Chisholm Building
Street Address:	128 Dalton Street
Legal Description:	Pt TS 263
Architect:	EA Williams (Napier)
Builder:	JW Fox & Co Ltd
Date of completion:	1931
Construction:	Single storey, reinforced concrete & brick
Cost:	£2137 (contract)
Building permits:	1931 - building, £2137 with specifications 1959 - alterations, £382 1963 - alterations, subdivide, £585 1966 - erect aluminium awning, £164 1980- renovate & recondition interior, erect pergola to outbuildings, \$5000 See <u>www.napierplanning.govt.nz</u> (click 'property info' link)
Original owner & Function:	Penman & Co Confectionary warehouse & shop
Current owner & Function:	P & B Solt Shops
Occupied by:	Kingdom Music
Plans in existence:	<u>Building File</u> 1931 - 2 sheets, 1 original drawing
Photo references:	Daily Telegraph 21/1/33 - exterior
	<u>Carnival Book- The City Beautiful</u> pg 74- 1933 - exterior
Written references:	Daily Telegraph 31/7/31 - tenders called for building 21/8/31 - contract let, construction to commence
Historical Notes:	Original façade intact underneath awning and cladding
District Plan:	Heritage Item Number 31 in Appendix 13

# 105 Chisholm Building



Name of Building:	Gaiety Theatre
Street Address:	88-94 Dickens Street
Legal Description:	Pt Tn Sec 264
Architect:	Finch & Westerholm (Napier)
Builder:	Holder Bros Ltd
Date of completion:	1931
Style:	Spanish Mission
Construction:	2 storeys, reinforced concrete
Cost:	£1917
Building permits:	<ul> <li>1949 - alterations to theatre, £349</li> <li>1949 - extra lavatories, £400</li> <li>1963 - extra partitions and plumbing work, £300</li> <li>1965 - internal partition work and drainage, £5105</li> <li>1975 - alterations for takeaway bar, \$7500</li> <li>1986 - demolish internal concrete wall, remove and replace shop-front with specifications, \$7000</li> <li>See www.napierplanning.govt.nz (click 'property info' link)</li> </ul>
Original owner & Function:	HW Thompson Variety theatre
Current owner & Function:	Northbridge Holdings Ltd Café, Shop & Exhibition
Occupied by:	Mossys Café / 2 dollar shop/ Trainworld
Plans in existence:	<u>Building File</u> 1931 - 3 sheets of plans + 1 original 1949 - 2 sheets alterations for new toilet block
Photo references:	<u>Art Deco Napier – 5<sup>th</sup> edition</u> pg 55 - exterior
	<u>Berry Library HB Museum</u> 1931 - quake damage
	<u># W 111 (a) &amp; (b)</u> 1930s - restore theatre
	<u>Daily Telegraph</u> 17/11/87 - detail of facade (colour) 10/12/90 - photo of Wine Bar interior

	<u>The Art Deco City – 3<sup>rd</sup> Edition</u> Pg 21 – window detail
Written references:	<u>Daily Telegraph</u> 17/6/31 - theatre re-opening that evening
Historic Places Trust classification:	2 (listed as the 'Silver Spade Cabaret Building')
Historical notes:	First earthquake damage assessment noted, "Front wrecked, exterior walls (concrete) stood well". Reconstructed with 'Persian' style décor and black trellis ceiling. 1990 - December, Wine Bar opens in remodelled interior 1960s - The 'Top Hat' Dance Hall operated upstairs and was a Napier institution for a decade
District Plan:	Heritage Item Number 34 in Appendix 13



Name of Building:	Eames Building
Street Address:	44 Dickens Street
Legal Description:	Lot 1 DP 12690
Architect:	JT Watson (Napier)
Builder:	WL Atherfold
Date of completion:	1945
Style:	Art Deco
Construction:	Single storey, reinforced concrete
Cost:	£5560 (contract)
Building permits:	1945 - building, £5560 1962 - replace shop front & modernise, £1200 1982 - temporary premises for National Bank, \$36 225, with specifications 1984 - shop front alterations, \$1650 See <u>www.napierplanning.govt.nz</u> (click 'property info' link)
Original owner & Function:	AB Eames & Co Shop & office
Current owner & Function:	Deca Investments Ltd Shop & office
Occupied by:	Superior Sleep
Plans in existence:	<u>Building File 'X70'</u> 1945 - 2 sheets 1982 - plans
Photo references:	<u>Art Deco Trust</u> 1989 - exterior (colour)
Written reference:	
Historical notes:	Some decorative elements were removed in 1985
District Plan:	Heritage Item number * to be inserted in Appendix 13

# 107 Eames Building



### 108 Golden Crown

Name of Building:	Golden Crown
Street Address:	38 Dickens Street
Legal Description:	Pt TS 268
Style:	Spanish Mission
Construction:	2 storeys, reinforced concrete
Cost:	
Building Permits:	See <a href="https://www.napierplanning.govt.nz">www.napierplanning.govt.nz</a> (click 'property info' link)
Current owner & Function:	J & PS Yee Shop, apartment
Occupied by:	Kathmandu
Historic Places Trust classification:	2
Photo references:	<u>Art Deco Trust</u> 1989 - exterior (colour)
District Plan:	Heritage Item Number 33 in Appendix 13



## 109 Automobile Association Building (Former)

Name of Building:	Automobile Association Building (Former)
Street Address:	14 Herschell Street
Legal Description:	Lot 3 DP 6096, Lots 1 & 4 DP 6089 and Pt Lots 1 & 2 DP 1783
Architect:	LG Williams
Builder:	AB Davis & Sons
Date of completion:	1939
Style:	International Style
Construction:	2 storeys, reinforced concrete front cavity brick and reinforced concrete hipped roof Ground floor - 13' stud, heart Matai floor, maple and walnut panelling with plaster First floor - 10'6" stud, concrete floor
Cost:	£8848 (contract)
Building permits:	<ul> <li>1939 - business premises, £8848 with specifications</li> <li>1961 - alterations, £295</li> <li>1969 - alterations including mezzanine floor, \$27 000</li> <li>1972 - alterations to technical department, \$2750 with specifications</li> <li>1980 - office alterations, \$29 221 with specifications</li> <li>See www.napierplanning.govt.nz (click 'property info' link)</li> </ul>
Original owner & Function:	Automobile Association Office
Current owner & Function:	G & P Archie Backpackers
Occupied by:	Archie's Bunker Backpackers
Historic Places Trust classification:	2
Plans in existence:	<u>Building File 'X436'</u> 1906 - original plan (draughting film) of Napier Club Premises by W Finch

## 109 Automobile Association Building (Former)

	1939 - 2 sheets original plans, paper with watercolour 1969 - 17 sheets 1972 - 2 sheets 1980 - 12 sheets construction drawings
	<u>Natusch Partnership File D/S A5</u> 1939 - plans 1969 - plans 1972 - plans 1974 - plans for office alterations
Photo references:	
Written references:	Daily Telegraph 3/7/39 & 30/8/39
Historical notes:	1938 - section sold, £1000 1986 - sold for \$235 000

District Plan: Heritage Item Number 114 in Appendix 13



Name of Building:	Taradale Town Hall
Street Address:	8 Meeanee Road
Legal Description:	Lot 2 DP 22047
Architect:	EA Williams
Builder:	George H Wilson
Date of completion:	1932
Style:	Art Deco
Construction:	Reinforced Concrete
Cost:	£1995 (contract)
Building Permits:	See <a href="https://www.napierplanning.govt.nz">www.napierplanning.govt.nz</a> (click 'property info' link)
Original owner & Function:	Taradale Borough Council Town Hall
Current owner & Function:	Napier City Council Hall
Occupied by:	Owner
Plans in existence:	
Photo references:	<u>Art Deco Napier – 5<sup>th</sup> edition</u> pg 82 - exterior (colour)
	The Art Deco Architecture of Napier pg 36 - front façade
	Daily Telegraph 28/11/36
	<u>The Art Deco City – 3<sup>rd</sup> Edition</u> Pg 34 front elevation and down-pipe detail
Written references:	Daily Telegraph 25/2/32 - tenders called for building 11/3/32 - 18 tenders received before contract let 27/7/32 - town hall opening 14/9/33
Historical notes:	1931 - £2500 negotiated for rebuilding hall 1992 - major remodelling of main hall
District Plan:	Heritage Item Number 140 in Appendix 13

### 110 Taradale Town Hall





Name of Building:	Taradale Hotel (McDonalds)
Street Address:	330 Gloucester Street
Legal Description:	Lots 1 & 2 DP 26682
Architect:	EA Williams (Napier)
Date of completion:	1931
Style:	Spanish Mission / Art Deco
Construction:	Single storey, reinforced concrete
Cost:	
Building permits:	<ul> <li>1931 - hotel, specifications only</li> <li>1957 - alteration &amp; additions, £17 000 with specifications</li> <li>1962 - alterations to private bar &amp; courtyard, specifications only</li> <li>1968 - additions, \$23 000 with specifications</li> <li>1974 - bottle store, \$49 000 with specifications</li> <li>1976 - alterations to toilets in lounge bar, \$4100</li> <li>1979 - alterations to toilets in public bar, \$898</li> <li>1980 - alterations to public bar, \$5700</li> <li>See www.napierplanning.govt.nz (click 'property info' link)</li> </ul>
Original Function:	Hotel
Current owner & Function:	McDonalds Systems of NZ Ltd Restaurant
Occupied by:	McDonalds
Plans in existence:	Building File 'X419' 1931 - 1 original drawing on linen 1957 - 9 sheets 1961-62 - 3 sheets 1968 - 9 sheets 1974 - 18 sheets
Photo references:	<u>Art Deco Napier – 5<sup>th</sup> edition</u> pg 82 - exterior (colour)
Written notes:	
Written notes: Historical notes:	Remodelled and partly rebuilt in 1996 for McDonalds restaurant. Some Art Deco decorative elements added to the interior and new entrance canopy built.

## 111 Taradale Hotel (McDonalds)





#### 112 Crown Hotel

Name of Building:	Crown Hotel
Street Address:	22 Waghorne Street
Legal Description:	Lot 1 & Pt Lot 2 DP 6073, Lot 1 DP 11170
Architect:	EA Williams
Builder:	HC Curtlett Construction Co
Date of completion:	1932
Style:	Spanish Mission
Construction:	2 storeys, reinforced concrete & brick roof, marseilles tile
Cost:	£7245 (contract)
Building permits:	1931 - temporary hotel, £175 1932 - hotel, £7245 with specifications 1965 - toilets & showers, £430 1969 - bar alterations, \$3945 1971 - addition of bottlestore, \$6000, with specifications See <u>www.napierplanning.govt.nz</u> (click 'property info' link)
Original owner & Function:	PJ Annan Hotel
Current owner & Function:	Landmacs Holdings Ltd Hotel / Bar
Occupied by:	Being refurbished 2004
Plans in existence:	<u>Building File 'X55'</u> 1932 - 4 sheets original plans 1965 - 1 sheet proposed first floor alterations 1969 - plans 1971 - 2 sheets
	<u>Natusch Partnership File D/S C9</u> 1932 - plans 1965 - plans
Photo references:	Daily Telegraph 21/1/33 - exterior
	<u>Art Deco Napier – 5<sup>th</sup> edition</u> pg 80 - exterior (colour)

#### 112 Crown Hotel

Written references:

Daily Telegraph 12/7/32 – 13/7/32- tenders called for building 3/8/32 - contract let

Historical notes:

District Plan:

Group 2 in the Appendix to Section 17 of the Ahuriri Plan



#### 113 Union Hotel

Name of Building:	Union Hotel
Street Address:	3 Waghorne Street
Legal Description:	Lot 5 & 6 DP 6105
Architect:	Edmund Anscombe (Hastings)
Builder:	WM Angus Ltd
Date of completion:	1931
Style:	Spanish Mission/Art Deco
Construction:	2 storeys, reinforced concrete & brick
Cost:	£7000 (contract)
Building permits:	1966 - alterations, £2300 with specifications 1969 - new roof, \$1200 1988 - alterations, \$8000 with specifications See <u>www.napierplanning.govt.nz</u> (click 'property info' link)
Original owner & Function:	E Newbigin Hotel
Current owner & Function:	W & L Roughan Hotel/Restaurant
Occupied by:	Union Hotel, Porto Restaurant, Harstons Café
Plans in existence:	<u>Building File 'X290'</u> 1966 - 12 sheets 1969 - plan 1988 - plans
Photo references:	<u>Daily Telegraph</u> 21/1/33 – exterior
	<u>Art Deco Napier – 5<sup>th</sup> Edition</u> pg 81 – exterior colour
Written references:	Daily Telegraph 24/9/31 - tenders called for building 15/10/31 - contract let 17/5/31 - hotel completed-walls in light buff, blocked out to give a stone finish, exterior modelled on HB Farmers building in Hastings 11/11/31
Historical notes:	
District Plan:	Group 2 in the Appendix to Section 17 of the Ahuriri Plan.

### 113 Union Hotel



Name of Building:	Richardson's Building
Street Address:	46 Bridge Street
Legal Description:	Lot 3 DP 2153
Architect:	Natusch & Sons
Builder:	
Date of completion:	1932
Style:	Art Deco
Construction:	single storey, reinforced concrete
Cost:	
Building Permits:	See <a href="https://www.napierplanning.govt.nz">www.napierplanning.govt.nz</a> (click 'property info' link)
Original owner & Function:	E G Richardson & Co Shipping Office & Warehouse
Current owner &	British American Tobacco (NZ) Ltd
Function:	Façade
Function:	
Function: Occupied by: Historic Places Trust	
Function: Occupied by: Historic Places Trust classification:	Façade <u>Natusch Partnership</u> D/S R1
Function: Occupied by: Historic Places Trust classification: Plans in existence:	Façade <u>Natusch Partnership</u> D/S R1 1968 <u>Art Deco Napier – 5<sup>th</sup> Edition</u>
Function: Occupied by: Historic Places Trust classification: Plans in existence:	Façade <u>Natusch Partnership</u> D/S R1 1968 <u>Art Deco Napier – 5<sup>th</sup> Edition</u> Pg 81 – front elevation <u>The Art Deco City – 3<sup>rd</sup> Edition</u>
Function: Occupied by: Historic Places Trust classification: Plans in existence: Photo references:	Façade <u>Natusch Partnership</u> D/S R1 1968 <u>Art Deco Napier – 5<sup>th</sup> Edition</u> Pg 81 – front elevation <u>The Art Deco City – 3<sup>rd</sup> Edition</u>

# 114 Richardson's Building



### 115 National Tobacco Co. Building

Name of Building:	National Tobacco Company Building
Street Address:	Bridge, Ossian and Lever Streets
Legal Description:	Tn Sec 604
Architect:	JA Louis Hay
Builder:	Faulknor Construction
Date of completion:	1933 approx
Style:	Chicago School
Construction:	Single storey, reinforced concrete with acetone welded steel frame
Cost:	£7800 (contract)
Building Permits:	See <a href="https://www.napierplanning.govt.nz">www.napierplanning.govt.nz</a> (click 'property info' link)
Original owner &	Gerhard Huscheer (Managing Director of the National Tobacco Company)
Function:	Factory & offices
Current owner & Function:	British American Tobacco (NZ) Ltd Factory & offices
Occupied by:	Owner
Historic Places Trust classification:	1
Plans in existence:	
Photo references:	<u>Art Deco Napier – 5<sup>th</sup> Edition</u> pg 76-78 - entrance & lobby details
	<u>Berry Library HB Museum</u> 1930s - tinted photo showing original colours 1987 - building being touched up, photo on dome in foyer (colour)
	<u>The Art Deco City – 3<sup>rd</sup> Edition</u> Pg 32-33 – front elevation/internal details
	<u>The New Napier – 2<sup>nd</sup> Edition</u> Pg 11
	Louis Hay Architect Pg 48-49

#### 115 National Tobacco Co. Building

<u>The City Beautiful – 1933</u> Pg 11

Daily Telegraph 29/9/89 - front facade of office (colour)

Written references: Daily Telegraph 10/10/32 - tenders called for addition to factory & offices
Art Deco Trust Information sheet no. 1
Historical notes: 1957 - sold to Rothmans
1988 - received Art Deco Trust award 1990 - upgraded to Supreme award Dome in Rothmans foyer drawn by Thelma Williamson while she worked as a draughtsperson in Hays office 1995 - Exterior refurbished and repainted in original colour scheme Known as the 'Rothmans Building' from 1956-2001 when the original name was reinstated with the original bronze letters
District Plan: Group 1 in the Appendix to Section 17 of the Ahuriri Plan.



# 115 National Tobacco Co. Building





## 116 Community Centre (Former Women's Rest)

Name of Building:	Community Centre (Former Women's Rest)
Street Address:	5 Clive Square East
Legal Description:	Lot 3 DP 22314
Architect:	Louis Hay
Builder:	
Date of Completion:	1925
Style:	Prairie Style
Construction:	
Cost:	
Building Permits:	1969 - erect block of toilets \$ 6135 1969 - permit for Plumbing & drainage work, \$1235 1981 - extend to alter community advice bureau, \$ 132,000 1983 - alterations to memorial square hall, \$132,000 1987 - erect a sign See <u>www.napierplanning.govt.nz</u> (click 'property info' link)
Original Owner & Function:	
Current Owner & Function:	Napier City Council Public conveniences, hall and Citizens Advice Bureau
	community facilities
Occupied By:	community facilities C.A.B
Occupied By: Plans in existence:	
	C.A.B 1981 - alteration plans & specifications 1994 - drainage plan
Plans in existence:	C.A.B 1981 - alteration plans & specifications 1994 - drainage plan 1993 - alteration plans & specifications <u>Art Deco Napier 5<sup>th</sup> Edition</u>
Plans in existence:	C.A.B 1981 - alteration plans & specifications 1994 - drainage plan 1993 - alteration plans & specifications <u>Art Deco Napier 5<sup>th</sup> Edition</u> pg 57 – colour elevation <u>The Art Deco City – 3<sup>rd</sup> Edition</u>

#### 116 Community Centre (Former Women's Rest)

Historical notes: The building was damaged by the earthquake, but stood to form the core of the northern block of Tin Town. It was an integral part of Tin Town as the corrugated iron buildings were knitted on to this building. (A plaque on the building states that it was destroyed by the earthquake of 1931 and rebuilt in 1934 but this is incorrect as the photos of Tin Town show.)

This building is one of Louis Hay's true Prairie style buildings which is domestic in style. Although it has been altered many times it has remained true to its original design.

Historic Places Trust Classification:

2

District Plan:

Heritage Item Number 12 in Appendix 13



Name of Building:	Cathedral Lane Academy
Street Address:	11 Cathedral Lane
Legal Description:	Lot 2 DP 6124
Architect:	W Atherfold
Builder:	W Atherfold
Date of Completion:	1939
Style:	Art Deco
Construction:	Timber frame with plaster
Cost:	
Building Permits:	1964 – conversion of house to offices 1990 – alterations to offices 2002 - alterations to form language school See <u>www.napierplanning.govt.nz</u> (click 'property info' link)
Original Owner & Function:	Percy Wilkinson House & Music School
Current Owner & Function:	Sryan Trustee Company Ltd Language School
Occupied By:	Cathedral Lane Academy
Plans in existence:	1933 – subdivision plan 1939 – drainage plan 1964 – plans for alterations to offices 1990 – plans for alterations to offices
Photo references:	<u>Art Deco Napier – 5<sup>th</sup> edition</u> pg 45 (but wrong text for this building)
Written references:	<u>Art Deco Napier - 5<sup>th</sup> edition</u> pg 27-28
Historical notes:	One of only 2 pre-war buildings in the CBD representing Functional Modernism (a style that gained momentum at the end of the 1930's and dominated architecture until the 1970's).
Historic Places Trust Classification:	
District Plan:	

## 117 Cathedral Lane Academy



## 118 Former Hector McGregor's Building

Name of Building:	Former Hector McGregor's Building
Street Address:	105 Marine Parade
Legal Description:	Pt Tn Sec 271
Architect:	
Builder:	
Date of Completion:	
Style:	
Construction:	
Cost:	
Building Permits:	1964 - alterations to turn into coffee bar & dance club, £1300 1965 - erect 2 toilets, £330 1967 - alter interior of building, \$4770 1968 - alter shop front and interior, \$3733 1978 - alter tearooms, \$7377 See <u>www.napierplanning.govt.nz</u> (click 'property info' link)
Original Owner & Function:	Hector McGregor Ltd Electrical Store
Current Owner & Function:	Norshka Holdings Ltd Restaurant/Apartment
Occupied By:	Thien Thai
Plans in existence:	
Photo references:	
Written references:	
Historical notes:	
Historic Places Trust Classification:	
District Plan:	

# 118 Former Hector McGregor's Building



Name of Building:	Former Soldiers' Club
Street Address:	39 Marine Parade
Legal Description:	Lot 4 DDP 427
Architect:	Louis Hay
Builder:	
Date of Completion:	1920 (Foundation stone laid 25 <sup>th</sup> April 1916)
Style:	Prairie Style
Construction:	
Building Permits:	1930 - alterations & specifications, £140 1930 - alterations & specification, £1640 1994 - cancelled sign permit See <u>www.napierplanning.govt.nz</u> (click 'property info' link)
Original Owner & Function:	Henry Bodley
Current Owner & Function:	Byron Duncan Restaurant
Occupied By:	Mussel Boys
Plans in existence:	1930 - plans 1932, 41, 58, 63 - drainage plans 1987 - plans for restaurant 1994 - plans for sign
Photo references:	It appears in the background of the Marine Parade photos at the HB Museum.
	<u>The Art Deco City 3<sup>rd</sup> Edition</u> Pg 24 – front elevation and interior hallway detail
	Louis Hay Architect Pg 38
Written references:	
Historical notes:	Designed in 1916 but not built until 1920. The first club of returned servicemen established after World War 1.
Historic Places Trust Classification:	
District Plan:	

#### 119 Former Soldiers' Club





Name of Building:	NZ Shipping Co Building Ltd
Street Address:	60 West Quay
Legal Description:	Lot 2 DP 23010 Lot 1 DP 6028
Architect:	Edmund Anscombe
Builder:	
Date of Completion:	
Style:	Stripped Classical
Construction:	Reinforced Concrete
Cost:	
Building Permits:	1993 - refurbish of building, \$29,360 See <u>www.napierplanning.govt.nz</u> (click 'property info' link)
Original Owner & Function:	NZ Shipping Company
Original Owner & Function: Current Owner & Function:	NZ Shipping Company Thames Holdings Ltd Restaurant
Current Owner	Thames Holdings Ltd
Current Owner & Function:	Thames Holdings Ltd Restaurant
Current Owner & Function: Occupied By:	Thames Holdings Ltd Restaurant Provedore 1931 - drainage plan
Current Owner & Function: Occupied By: Plans in existence:	Thames Holdings Ltd Restaurant Provedore 1931 - drainage plan
Current Owner & Function: Occupied By: Plans in existence: Photo references:	Thames Holdings Ltd Restaurant Provedore 1931 - drainage plan 1993 - restaurant alterations The Daily Telegraph
Current Owner & Function: Occupied By: Plans in existence: Photo references: Written references:	Thames Holdings Ltd Restaurant Provedore 1931 - drainage plan 1993 - restaurant alterations The Daily Telegraph

# 120 NZ Shipping Co Building Ltd



Name of Building:	Ellison & Duncan Facade
Street Address:	1 Barry Street
Legal Description:	Lot 14 DP 24487
Architect:	Louis Hay
Builder:	
Date of Completion:	1933
Style:	Art Deco
Construction:	Reinforced concrete
Cost:	
Building Permits:	1994 - Resource Consent 1994 - relocation of concrete facade, \$35 000 See <u>www.napierplanning.govt.nz</u> (click 'property info' link)
Original Owner & Function:	Ellison & Duncan Offices for traders and ship merchants
Current Owner & Function:	Napier City Council
Occupied By:	Not Applicable
Plans in existence:	1994 - relocation plans
Photo references:	1994 - Daily Telegraph Daily Telegraph Carnival Issue
	<u>The Art Deco City – 3<sup>rd</sup> Edition</u> Pg 28- front elevation and column detail
Written references:	Daily Telegraph 6/6/32 & 1994
Historical notes:	<ul> <li>The Ellison and Duncan Company were established in 1885 in Ahuriri.</li> <li>The building originally faced Union Street</li> <li>In 1994 the building was demolished and the façade was moved to its present location</li> <li>The façade has become a 'work of art' since it was separated from its building and moved to its current location.</li> <li>1994 - sold to Napier City Council</li> <li>1994 - winner of Art Deco Trust Supreme Award</li> </ul>
	Murals by Brenda Morrell

Historic Places Trust Classification:

District Plan:

Group 2 in the appendix to Section 17 of the Ahuriri Plan



# 122 Ranui Flats

Name of Building:	Ranui Flats
Street Address:	541 Marine Parade
Legal Description:	Lot 1 DP 3822 & Lot 3 & 4 DP 146
Architect:	William John Green (Designer) A. Garnett (Architect)
Builder:	Mr Butcher
Date of Completion:	1938
Style:	Streamline Moderne Style
Construction:	Concrete exterior with Rimu and Matai interior
Cost:	
Building Permits:	See <a href="https://www.napierplanning.govt.nz">www.napierplanning.govt.nz</a> (click 'property info' link)
Original Owner & Function:	Purpose built apartments
Current Owner & Function:	Okepuha Family Trust Accommodation premises
Occupied By:	Tenants
Plans in existence:	Original plans held by W.J. Green's son, D.W. Green.
Photo references:	<u>Art Deco Napier – 5<sup>th</sup> Edition</u> pg 83 – front elevation
	<u>The Art Deco City – 3<sup>rd</sup> Edition</u> Pg 34 – front elevation
Written references:	
Historical notes:	Napier's only example of the Streamline Moderne phase of Art Deco style, which appeared in the late 1930's after the reconstruction was completed. 1994 - Art Deco Improvement Grant of \$450
Historic Places Trust Classification:	
District Plan:	




# 123 Napier Club

Name of Building:	Napier Club
Street Address:	49 Marine Parade
Legal Description:	Lot 1 DP 162
Architect:	E.A. Williams (supervised by Louis Hay)
Builder:	Walker & McBeath
Date of completion:	1933
Style:	Spanish Mission
Construction:	Reinforced concrete & timber with corrugated iron roof
Cost:	
Building permits:	see <a href="https://www.napierplanning.govt.nz">www.napierplanning.govt.nz</a> (click 'property info' link)
Original owner & Function:	The Napier Club Private club
Current owner & Function:	Walt Property Group Ltd Restaurant
Occupied by:	Hogs Breath Cafe
Plans in existence:	Building File X162
Photo references:	Berry Library HB Museum 1932 – construction of the Club
Written references:	Daily Telegraph 11/10/32 and 7/14/33
Historical notes:	Prior to the earthquake the site was occupied by Dr Moore's Hospital.
	The Napier Club was established in 1880 and acquired its club charter in 1905. The Club was based in this building from 1933 to 2003.
Historic Places Trust Classification:	

District Plan:





# **DEMOLISHED BUILDINGS**

#### A South British Insurance

Name of Building:	South British Insurance Company (Demolished 1975)
Street Address:	Cnr 11 Browning Street & Herschell Street
Legal Description:	Lots 5,6 & 7 DP 6372
Architect:	EA Williams (Napier)
Builder:	Burlington Bros. & McMillan
Date of completion:	1933
Style:	Art Deco
Construction:	Reinforced concrete
Cost:	£3500 (contract)
Building permits:	1932 - building, £3500 with specifications 1959 - alterations, specifications only
Original owner & Function:	South British Insurance Company Offices
Current owner & Function:	Napier City Council Carpark
Plans in existence:	<u>Building File 'X211'</u> 1932 - 4 sheets original drawing (p,I & w) 1959 - 2 sheets
	<u>Natusch Partnership File</u> D/S S
Photo references:	<u>The City Beautiful</u> pg 46 -1933 - exterior
	<u>The New Napier</u> Pg 7
	Art Deco Trust 1930's exterior
Written references:	<u>Daily Telegraph</u> 12/11/32 - tenders called for building 1/12/32 and 2/12/32
Historical notes:	Demolished 1975 for a new Williams & Kettle high rise development which did not proceed.

# A South British Insurance



## **B** Norwich Union Insurance

Name of Building:	Norwich Union Life (Demolished 1983)
Street Address:	90 Hastings Street
Architect:	Atkin & Mitchell (Wellington) - architects to the bank
Builder:	Totterdell Ltd
Date of completion:	1932
Style:	Classical revival / with Art Deco motifs
Construction:	Single storey reinforced concrete
Cost:	£3100 (contract)
Building permits:	1932 - building, £3100 1974 - additions, \$10 385 with specifications
Original owner & Function:	The Bank of Australasia- bank premises
Plans in existence:	<u>Building File 'X609'</u> 1932 - 7 sheets of original plans, paper with water-colouring including 2 full page elevations
	Natusch Partnership File D/S N4 1956, 1970, 1974, alteration plans
Photo references:	<u>Berry Library HB Museum</u> 1937 - photo showing facade
	<u>#6985 (a) - (c)</u> 1937 - Norwich Union & National Bank building before & during demolition
	The Art Deco Architecture of Napier 1981 lintel on interior doorway
	<u>The Art Deco City – 3<sup>rd</sup> Edition</u> Pg 5 & 18 - front elevation
	<u>The New Napier – 2<sup>nd</sup> Edition</u> Pg 7
	James White slides held by Berry Library HB Museum & Art Deco Trust
Written references:	<u>Daily Telegraph</u> 14/9/32 - tenders called for building 12/2/32, 9/9/32, 15/9/32, 15/10/32 and 4/4/33

#### **B** Norwich Union Insurance


#### Historical notes:

In 1951 the Bank of Australasia merged with the Union Bank to become the ANZ Bank.

1956 - sold to Norwich Union

National Bank purchased the building for expansion and demolished it in 1983.

Site now occupied by new National Bank.



## C National Bank

Name of Building:	National Bank (Demolished 1983)
Street Address:	90 Hastings Street
Legal Description:	Lot 1 DP 4833 Pt TS 173
Architect:	Atkin & Mitchell (Wellington)
Builder:	Fletcher Construction & Co
Date of completion:	1933
Style:	Stripped Classical
Construction:	2 storeys reinforced concrete
Cost:	£5867 (contract)
Building permits	1933 - bank, £5867 1963 - alter & modernise 1st floor, \$19 200 with specifications
Original owner & Function:	National Bank Bank premises
Plans in existence:	<u>Building File 'X172'</u> 1933 - 7 sheets original drawings (p&w) 1963 - 5 sheets
Photo references:	<u>Berry Library HB Museum</u> #6069 1973 - photo showing facade
	#6985 (a) - (c) 1983 - National Bank & Norwich Union buildings before & during demolition
	HB Berry Memorial Library Scrap Book #1 1985 - Listener photo of freeze detail
	The Art Deco Architecture of Napier 1981 - decoration detail from facade
	James White slides at HB Berry Library
	<u>The New Napier – 2<sup>nd</sup> Edition</u> Pg 14
	<u>The Art Deco City – 3<sup>rd</sup> Edition</u> Pg 5 – Hastings Street elevation just before demolition
Written references:	<u>Daily Telegraph</u> 12/12/32 - tenders called for new bank 16/9/33, 9/9/32 and 12/12/32
	281

## C National Bank

## Historical notes:

Original two-tone plaster finish randomly coloured to resemble Sydney sandstone (buff/biscuit)

Now new National Bank site



# D Commercial Bank of Australia

Name of Building:	Commercial Bank of Australia (Demolished 1961)
Street Address:	114 Hastings Street
Legal Description:	Pt Ts 272 (interest in R.O.W)
Architect:	Stanley Fearn
Date of completion:	1932
Style:	Stripped Classical
Construction:	2 storeys, reinforced concrete
Cost:	
Building permits:	1961-64 demolition of old building, erection of new premises, specifications only
Plans in existence:	<u>Building File 'X27'</u> 1961 - 15 sheets for new building
	<u>Natusch Partnership File D/S C3</u> 1931 - plans 1961 - alteration plans
Photo references:	<u>Daily Telegraph</u> 21/1/33 - bank interior
	Daily Telegraph Carnival Issue
	Berry Library HB Museum 1950 -photo of Emerson & Hastings Street intersection
Written references:	<u>Daily Telegraph</u> 26/2/32 - tenders called for bank 22/3/32
Listoriaal natas	


Historical notes:

# E Henry Williams

Name of Building:	Henry Williams Ltd (Demolished)
Street Address:	126 Hastings Street
Date of completion:	1933 (approximate)
Style:	Art Deco
Construction:	Single storey, reinforced concrete and brick, flat roof
Cost:	£5600
Building permits:	1964 - alterations to shop 1983 - alterations to shop
Original owner & Function:	H Williams & Sons Shop & office
Photo references:	<u>Art Deco Trust</u> Façade
	<u>The New Napier – 2<sup>nd</sup> Edition</u> Pg 31
Written references:	Daily Telegraph 1/2/33 - tenders called for building 7/9/33 and 2/2/33
Historical notes:	1982 - sold for \$312 500 1985 - sold for \$540 000 Demolished - site now new BNZ
	Another 'Williams' building built after Henry's death (1909) was constructed in 1911 by his eldest son Robert. This building can be found at 202 –216 Hastings Street.
	This site was purchased by Henry Williams in 1879 and remained in then Williams family until 1967 when it was purchased by Odlin Timber & Hardware Company Ltd.
	(Note: -there is another Williams building further along Hastings Street but this was designed by Louis Hay and although constructed as a

block of shops has now been converted into flats.)

# E Henry Williams



# F Napier Gas Company

Name of Building:	Napier Gas Company (Demolished 1988 for new AMP Building)
Street Address:	Marine Parade & 174 Hastings Street
Legal Description:	Lot 4 & 17 Pt 16 DP 548 TS 273/4
Architect:	EA Williams (Napier)
Date of completion:	1932
Style:	
Construction:	Single storey, reinforced concrete
Cost:	
Building permits:	1969 - alterations, \$1300 1974 - new shop front, \$2 000 1986 - from shop to entertainment centre, \$2 000
Original owner & Function:	Napier Gas Co Business premises
Historic Places Trust classification:	2
Plans in existence:	<u>Building File 'X169'</u> 1932 - 4 sheets (2 originals) 1969 - plan 1986 - plan
Photo references:	Berry Library HB Museum 1933-38 - building under construction, completed exterior & interior
	The Art Deco Architecture of Napier pg 28 - interior of showroom early 30's
	<u>Art Deco Trust</u> 1980's - facade decoration detail 1980's - facade from Hastings Street
	<u>The New Napier – 2<sup>nd</sup> Edition</u> Pg 18
Written references:	Daily Telegraph 16/12/32 - tenders called for building 6/1/36 and 14/8/33

#### Historical notes:

1983 - bought by Durney group for demolition

HB Museum Scrap Book 4

1988 - planning approval granted for an 8 storey AMP office block

Plans were released in May and Gas Company building was demolished


Unfinished Bridgeman/Covington building



# G Smith Building

Name of building:	H Smith Building (Demolished)
Street Address:	176 Hastings Street
Architect:	H Alfred Hill (Napier)
Builder:	WM Angus
Date of completion:	1932
Style:	
Construction:	Single storey, reinforced concrete
Cost:	£1352 (contract)
Building permits:	1932 - erect building £1352 + specifications 1972 - alter shopfront, \$3100 1975 - add mezzanine, \$500
Building permits: Original owner & Function:	1972 - alter shopfront, \$3100
Original owner &	1972 - alter shopfront, \$3100 1975 - add mezzanine, \$500 Harry Smith
Original owner & Function:	1972 - alter shopfront, \$3100 1975 - add mezzanine, \$500 Harry Smith Shops <u>Planning Department</u>

Name of Building:	ANZ (Demolished 1985)
Street Address:	105 Hastings Street
Legal Description:	Lot B TS 135
Architect:	Swan, Lawrence & Swan (Wellington) Peter Holgate (Engineer)
Builder:	Trevor Bros Ltd
Date of completion:	1932
Style:	
Construction:	Single storey, reinforced concrete and brick with steel frame
Cost:	£6946 (contract)
Building permits:	1932 - erect building, £6946 with specifications 1955 - alterations, specifications only 1974 - alterations, \$12900 with specifications 1978 - alterations, \$2000 1979 - alterations, \$19700 with specifications
Original owner & Function:	United Bank of Australia Bank premises
Diana in avistance.	Building File 'X244'
Plans in existence:	1932 - 3 sheets of originals 1955 - 3 sheets 1973 - 3 sheets alterations 1978 - plans 1979 - 4 sheets alterations
Photo references:	1932 - 3 sheets of originals 1955 - 3 sheets 1973 - 3 sheets alterations 1978 - plans
	<ul> <li>1932 - 3 sheets of originals</li> <li>1955 - 3 sheets</li> <li>1973 - 3 sheets alterations</li> <li>1978 - plans</li> <li>1979 - 4 sheets alterations</li> </ul> Berry Library HB Museum
	<ul> <li>1932 - 3 sheets of originals</li> <li>1955 - 3 sheets</li> <li>1973 - 3 sheets alterations</li> <li>1978 - plans</li> <li>1979 - 4 sheets alterations</li> <li>Berry Library HB Museum</li> <li>1960 - Emerson Street showing bank</li> <li>Daily Telegraph</li> </ul>
	<ul> <li>1932 - 3 sheets of originals</li> <li>1955 - 3 sheets</li> <li>1973 - 3 sheets alterations</li> <li>1978 - plans</li> <li>1979 - 4 sheets alterations</li> <li>Berry Library HB Museum</li> <li>1960 - Emerson Street showing bank</li> <li>Daily Telegraph</li> <li>30/01/85 - bank demolition</li> <li>The New Napier – 2<sup>nd</sup> Edition</li> </ul>



# I Canning Loudon & Derry

Name of Building:	Canning, Loudon & Derry (Demolished)
Street Address:	104 Tennyson Street
Legal Description:	Lot B TS 162
Architect:	
Builder:	
Date of completion:	1931 - reinstated
Style:	
Construction:	walls - brick and reinforced concrete roof - gable with CGI concrete floors
Cost:	
Building permits:	1961 - new office and showroom, \$800 1971 - new office building, \$25 000
Original owner & Function:	Canning Loudon & Derry (later sold to Salmon Motors) Garage
Written references:	Daily Telegraph 23/6/31 - reconditioning of garage almost complete 23/5/36 & 6/6/36
Historical notes:	1971 - building sold, \$20 000 garage demolished and new office building erected - total cost \$36 000

# J UFS Dispensary

Name of Building:	UFS Dispensary (Demolished)
Street Address:	265 Emerson Street
Legal Description:	Pt Lot 2 DP 641
Architect:	Finch & Westerholm (Napier)
Builder:	George H Wilson
Date of completion:	1932
Style:	Spanish Mission - originally (1985 Art Deco revival)
Construction:	2 storey, reinforced concrete front, reinforced concrete piers & brick panels ground floor - 12'9" stud first floor - 9'9" stud
Cost:	£1675 (contract)
Building permits:	1932 - shops, £1675 1941 - additions, £120 1957 - alterations, £3595 1986 - new building, \$327 654
Original owner & Function:	UFS Dispensary Chemist
Plans in existence:	<u>Building File 'X95'</u> 1986 - 14 sheets for new building + 2 specifications
	Natusch Partnership File D/S Finch 1931 - plans reconditioning
Written references:	Daily Telegraph 11/11/31 and 28/2/33
Photo references:	<u>Daily Telegraph</u> 29/4/86 - demolition photos 30/9/86 - interior construction and facade
	<u>Herald Tribune</u> 2/5/86 - demolition photos 15/9/86 - parapet detail new UFS 13/11/86 - street facade of new UFS
	Berry Library HB Museum Emerson Street showing UFS facade


#### Historical notes:

- 1974 shopfront of American Cedar was replaced in 1974
  - 1985 outcry to preserve facade unsuccessful
  - 1986 new building by Paris Magdalinos won NZIA award
  - 1988 new UFS wins Art Deco Trust Award
  - 2003 Business renamed Deco City Amcal Pharmacy



Name of Building:	E & D Building (Demolished)
Street Address:	167 Emerson Street & 46 Dalton Street
Legal Description:	Pt Lot 2 DP 5250
Architect:	EA Williams
Building:	Holder Bros
Date of completion:	1929 (reinstated 1932)
Style:	
Construction:	3 storeys, reinforced concrete faced with brick
Cost:	£3700 (contract)
Building permits:	<ul> <li>1932 - building specifications only</li> <li>1934 - construction of penthouse on roof</li> <li>1937 - first floor alterations, £200 with specifications</li> <li>1944 - additions &amp; alterations, specifications only</li> <li>1960 - new roof, £2945 with specifications</li> <li>1965, 72, 73, 75 - shop alterations</li> <li>1969 - alterations including mezzanine, \$14,000 with specifications</li> </ul>
Original owner & Function:	FW Trigg & J Hindermarsh Estate Shops & offices
Plans in existence:	<u>Building File 'X72'</u> 1972 - 4 sheets including, 2 drawings on linen 1969 - 10 sheets
Photo references:	<u>The City Beautiful</u> pg 15 - 1933 - exterior
Written references:	Daily Telegraph 7/8/31 - E&D to be reinstated, little damage, except ground floor gutted by fire 2/9/31 - immediate start on reconditioning 15/6/32
Historical notes:	The letters E and D stood for Emerson and Dalton
	1988 - sold in June to Hallensteins Properties and demolished for Hallensteins

# K E & D Building



# L Peach's Garage

Name of Building:	Peach's Garage (Demolished)
Street Address:	21 Dickens Street
Architect:	
Builder:	
Date of Completion:	1929/30
Style:	Art Deco
Construction:	Reinforced Concrete
Cost:	
Building permits:	
Original owner & Function:	J Peach & Co Garage
Photo references:	<u>Art Deco Trust</u> 1930s - facade
Historical notes:	1931 - the Ford garage survived the earthquake 1970's - remodelled as mail centre 1993 - demolished for carpark




# M Simmonds Building

Name of Building:	Simmonds Building (Demolished)
Street Address:	141 Emerson Street
Legal Description:	Lot 209 DP 579
Architect:	C Tilleard Natusch & Sons (Napier)
Builder:	Burlingham Bros & McMillan
Date of completion:	1932
Style:	
Construction:	2 storeys, reinforced concrete
Cost:	£3175 (contract)
Building permits:	1932 - shops with specifications 1966 - alter & repair interior, £2900 1974 - major additions, \$50 000 with specifications
Original owner & Function:	A Simmonds & Co Shop & business premises
Plans in existence:	<u>Building File 'X510'</u> 1932 - 6 sheets 1966 - 3 sheets
	<u>Natusch Partnership File D/S S2</u> 1932 - plans 1966 - plans
Photo references:	Daily Telegraph 21/1/33 - photo of entrance
	Daily Telegraph Carnival Issue
Written references:	Daily Telegraph 2/7/32 - tenders called for building 25/11/32 - building opening, detailed description of interior & façade 10/11/31 and 21/10/32
Historical notes:	Building demolished for Broadlands Arcade which is now Ocean Boulevard

# N Anderson & Hansen Motors

Name of Building:	Anderson & Hansen Motors Ltd (Demolished)
Street Address:	57 Dickens Street
Architect:	JA Louis Hay (Napier)
Builder:	Curtlett Construction Co
Date of completion:	1932
Style:	Spanish Mission
Construction:	2 storeys, reinforced concrete 4 shop fronts Terazzo marble & timber panel finish
Cost:	£5500 (contract)
Building permits:	
Original owner & Function:	Anderson & Hansen Garage
Photo references:	<u>Daily Telegraph</u> 21/1/33 - exterior facade
	Berry Library HB Museum 1932 - collection, exterior
	<u>Louis Hay Architect</u> Pg 45- 46
	<u>The New Napier – 2<sup>nd</sup> Edition</u> Pg 15
	<u>The City Beautiful – 1933</u> Pg 72
Written references:	Daily Telegraph 28/9/31 - contract let for building Other references – 29/8/31, 11/9/31 & 22/12/31
Historical notes:	First entirely new building to be completed after the quake
	Originally dark cream finish on façade


# N Anderson & Hansen Motors



#### **O** Stewart Greer Motors

Name of Building:	Stewart Greer Motors (Demolished)
Street Address:	81 Dickens Street
Architect:	JA Louis Hay (Napier)
Builder:	
Construction:	2 storeys, reinforced concrete & brick
Original owner & Function:	Stewart Nash Garage
Photo references:	<u>Berry Library HB Museum</u> 1973 – exterior
	<u>The New Napier – 2<sup>nd</sup> Edition</u> Pg 16
Written references:	<u>Louis Hay Architect</u> Pg 45-46


Historical notes: 1935 - Nash sold building to Stewart Greer Demolished for what is now Ocean Boulevard



## P HB Electric Power Board

Name of Building:	Hawkes Bay Electric Power Board (demolished)
Street Address:	173 Dickens Street
Legal Description:	DP 6006
Architect:	EA Williams
Builder:	Fletcher Construction
Date of completion:	1931 - reconditioned
Style:	
Construction:	2 storeys, reinforced concrete
Cost:	£1800 (contract)
Building permits:	1931 - reinstatement, £1800 1948 - conversion of garage to offices, £600
Original owner & Function:	HB Electric Co Business premises
Current owner & Function:	Napier HS Land Endowment
Occupied by:	Owner
Plans in existence:	Building File 1931 - 3 sheets
Written references:	
Historical notes:	1993 - Demolished for redevelopment
	Miniature power pylons that were on the façade, are now held by the Art Deco Trust.

# P HB Electric Power Board



# Q Ozone Building


Name of Building:	Ozone Building (Demolished)
Street Address:	98 Dickens Street
Legal Description:	Lots 1 & 2 DP 8257
Architect:	C Tilleard Natusch & Sons (Napier)
Date of completion:	1931 - reinstated
Style:	
Construction:	2 storeys, reinforced concrete
Cost:	
Building permits:	1964 - alterations, £625 1974 - new shopfront, \$600 with plan 1976 - alterations, \$2000
Original owner & Function:	Ozone Refreshments Co Shop & office
Plans in existence:	Building File 1915 - 1 sheet linen
	Plumbing & Drainage 1 sheet
Written references:	1915 - originally built to plans by A Murdoch for Robert Lee, reinstated after the earthquake. Later it also housed Vivienne's Beauty Salon
Historical notes:	1989 - demolished for National Provident Building

Name of Building:	Sargood Son & Ewen (Demolished)
Street Address:	28 Dickens Street
Legal Description:	Pt TS 268
Architect:	EA Williams
Builder:	Fletcher Construction Co Ltd
Date of completion:	1931 (probably pre-earthquake and reinstated in 1931)
Style:	
Construction:	2 storeys, reinforced concrete
Cost:	
Building permits:	1931 - warehouse, £439 1934 - addition to premises, JG Hill built, £120 1952 - alterations £826 1959 - alter building + specifications, £6800 1965 - extend dining rooms and restaurant for Golding "Dickens Building", £1000 + plan 1974 - change shopfront, \$800 1975 - alterations, \$2000 + plans and specifications
Original owner & Function:	Sargood Son & Ewen Warehouse
Plans in existence:	<u>Building File</u> 1931 - 1 sheet
	<u>Planning File</u> 1934 - 1 sheet original drawings 1952 - 1 sheet alterations 1959 - 4 sheets
Historical notes:	Demolished for new Westpac Bank premises

# S Thackeray House


Thackeray House (Demolished 1990)
Cnr Dickens & Munroe Street
Pt TS 356
J T Watson
WJ Rood
1938
Moderne
Single storey, plastered timber
1981 - renovations, \$9500
Dr EHJ Berry Consulting rooms
<u>Building File</u> 1938 - 2 sheets of plans 1981 - 2 sheets of renovations for A Styles, P Jennings and R Foote
Daily Telegraph 19/2/90 - colour photo of house
<u>Horizon Magazine</u> 1987 - facade (colour)
Art Deco Trust Exterior
<u>Art Deco Napier – 1<sup>st</sup> Edition</u> Pg 70-71
Originally a Victorian Cottage, Thackeray House was rebuilt in 1938 for the Berry's and used as a residence and consulting rooms
1990 - demolished for Countdown supermarket

# S Thackeray House



# T Gospel Hall

Name of Building:	Gospel Hall
Street Address:	5 Carlyle Street
Legal Description:	Lots 3 & 4 DP 267
Date of completion:	
Architect:	
Style:	Art Deco
Construction	Timber and Plaster
Original owner & Function:	Methodist Church Trustees Hall
Photo references:	<u>Art Deco Trust</u> 1980s - Photo of exterior (colour)
Written references:	<u>Art Deco Napier – 1<sup>st</sup> Edition</u> Pg 35
Historical notes:	1994 - sold by church to N Tucker 1997 - demolished for Tony's Tyre Service



# U Williams & Kettle Building

Name of Building:	Williams & Kettle Building
Street Address:	13 Browning Street
Legal Description:	
Architect:	
Builder:	
Date of completion:	1932
Style:	Art Deco
Construction	Single Storey Exterior had a grey cement finish (no colour added)
Cost:	
Building permits:	
Original owner & Function:	Williams & Kettle Stock and Station agents
Photo references:	Art Deco Trust
	Daily Telegraph Carnival Issue
	<u>The New Napier – 2<sup>nd</sup> Edition</u> Pg 7
Written references:	Daily Telegraph 12/12/31 & 25/9/34
	<u>Throughout the East Coast</u> A history of the Williams and Kettle firm – copy available at HB Museum
Historical notes:	Williams & Kettle are long established HB stock and station agents founded in 1880. There were branch offices from Gisborne to Dannevirke and many subsidiary buildings such as woolstores.
	The companies pre-quake building stood on the same site.
	Demolished 1975 (was next to the South British Insurance Building which has also now been demolished).

# U WIIiams & Kettle Building



Name of Building:	Mayfair Theatre
Street Address:	96 Emerson Street
Legal Description:	
Architect:	
Builder:	
Date of completion:	
Style:	
Construction:	
Cost:	
Original owner & Function:	Cinema
Plans in existence:	
Written references:	Daily Telegraph 31/7/34, 13/12/35 and 9/2/33
Photo references:	<u>The New Napier – 2<sup>nd</sup> Edition</u> Pg 46 –photo of the interior of the theatre
Historical notes:	One of the four cinemas built after the quake.
	The building has only been partly demolished. The front section, incorporating the foyer and Nibble Nook was pulled down for the Manchester Unity Building in 1965 but the auditorium still stands and is visible from Cathedral Lane.

Name of Building:	Cosmopolitan Club
Street Address:	225 Emerson Street
Legal Description:	
Architect:	E A Williams
Builder:	
Date of completion:	1932/33
Style:	Art Deco
Construction:	
Cost:	
Building permits:	
Original owner & Function:	The Cosmopolitan Club
Plans in existence:	
Written references:	<u>Daily Telegraph</u> 22/4/32, 7/10/33 & 13/10/33
Photo references:	Daily Telegraph Carnival Issue
	<u>Art Deco Trust Collection</u> Photo of the pre-quake building
Historical notes:	Sold in the late 1980's to Chase Corporation for a new development incorporating a cinema. A smaller version of the scheme was eventually built. The Art Deco Trust were given the doors of the Club and some leadlight windows which are on display at the Deco Centre.

#### **X** Dalton Chambers

Name of Building:	Dalton Chambers
Street Address:	93 Dalton Street
Legal Description:	Lot 2 DP 21781
Architect:	Finch & Westerholm (Napier)
Builder:	H Corridas
Date of completion:	1933
Style:	
Construction:	Single storey, reinforced concrete hipped roof, timber & iron
Cost:	£800 (contract)
Building permits:	1933 - building, £800 with specifications See <u>www.napierplanning.govt.nz</u> (click 'property info' link)
Original owner & Function:	Dalton Chambers syndicate Business premises & shops
Current owner & Function of the	J & D Finlay
redeveloped site:	Building Society
Occupied by:	Hastings Building Society
Plans in existence:	Natusch Partnership File D/S Finch 1933 - plans
Written references:	Building File 'X101' for permits
	Daily Telegraph 9/2/33 - plans for new Dalton Chambers 25/10/32 and 21/6/33
Photo references:	<u>The New Napier – 2<sup>nd</sup> Edition</u> Pg 16
Historical notes:	